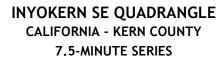
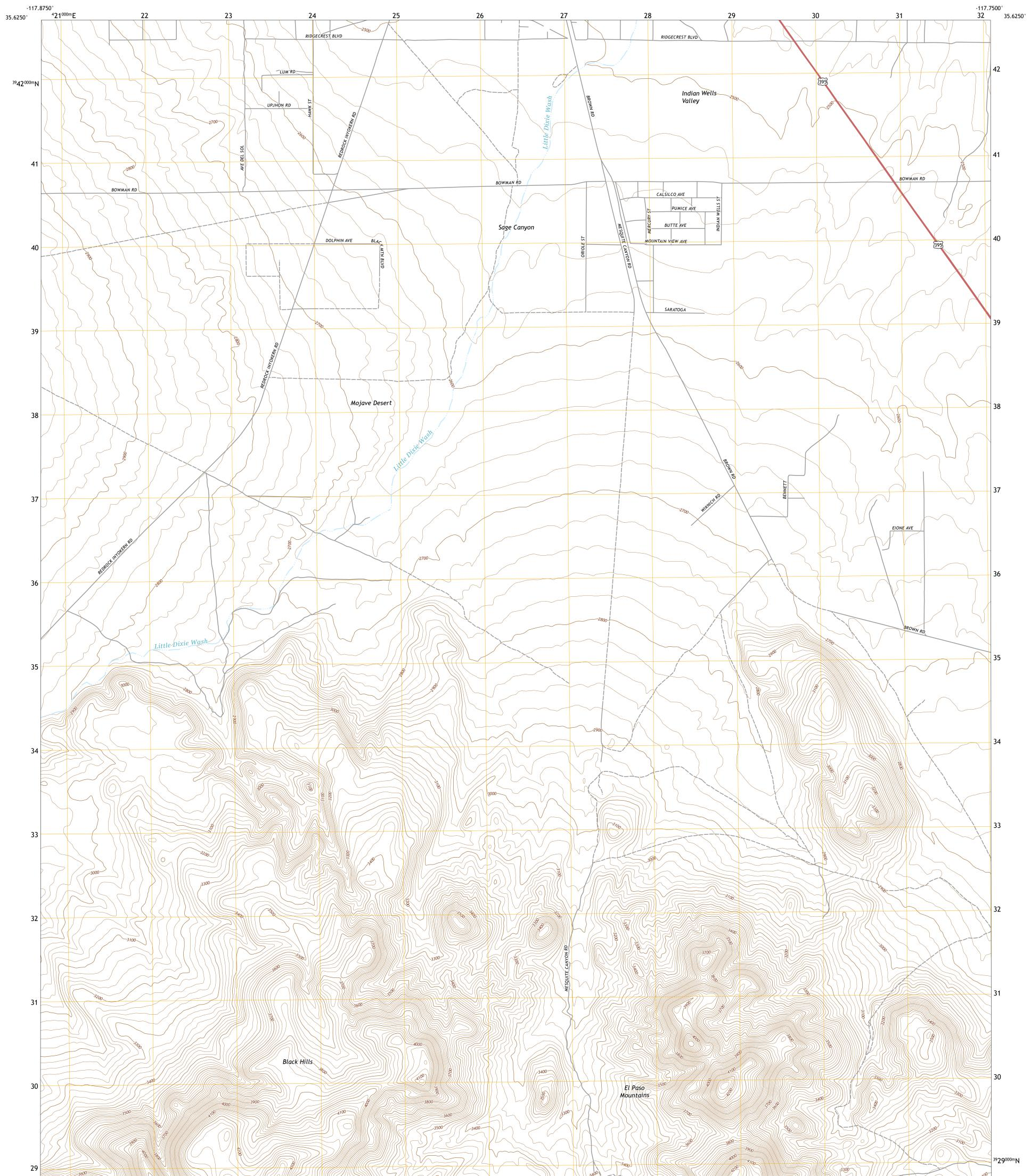


## U.S. DEPARTMENT OF THE INTERIOR U.S. GEOLOGICAL SURVEY



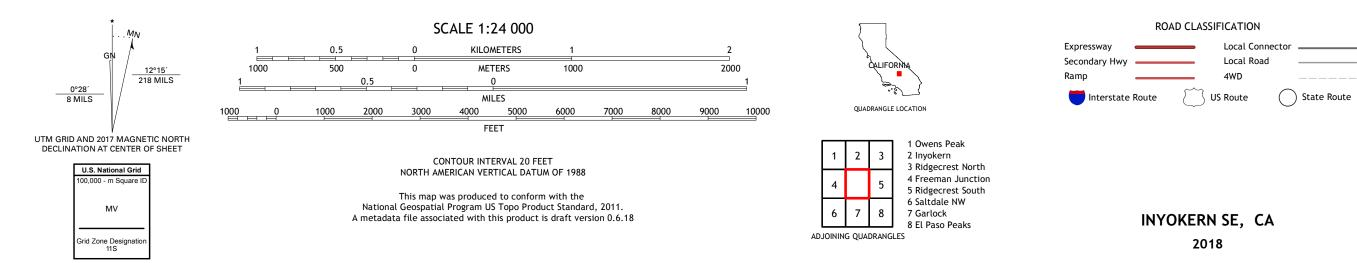






Produced by the United States Geological Survey North American Datum of 1983 (NAD83) World Geodetic System of 1984 (WGS84). Projection and 1 000-meter grid:Universal Transverse Mercator, Zone 11S This map is not a legal document. Boundaries may be generalized for this map scale. Private lands within government reservations may not be shown. Obtain permission before entering private lands.

......NAIP, July 2016 - October 2016 .......U.S. Census Bureau, 2016 ......GNIS, Not Available ......National Hydrography Dataset, 2001 - 2018 .....National Elevation Dataset, 2006 sources; see metadata file 2015 em....Not Available Imagery.... Roads..... Names..... 



## NSN. 7643016356660 NGA REF NO. USGSX24K21981