


685000mE

-120.8750° 38.2500°

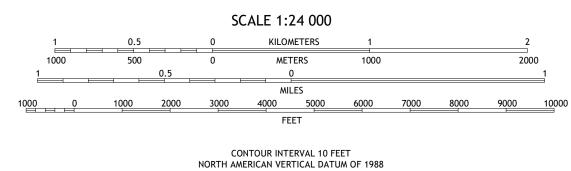
38.2500°

-121.0000°

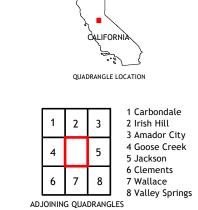


Grid Zone Designation

78



This map was produced to conform with the National Geospatial Program US Topo Product Standard.



83