


39.1250°

-120.1250°

50

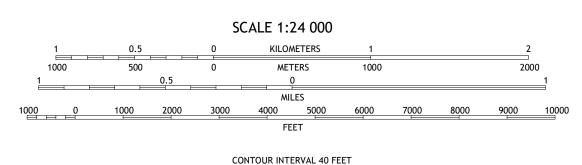


GJ KD

120°W

52

53



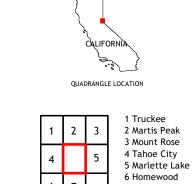
NORTH AMERICAN VERTICAL DATUM OF 1988

This map was produced to conform with the

National Geospatial Program US Topo Product Standard.

54

55

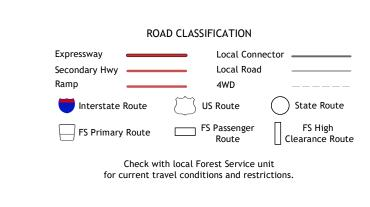


ADJOINING QUADRANGLES

7 Meeks Bay

8 Glenbrook

57



58

KINGS BEACH, CA, NV 2021

<sup>7</sup>59<sup>000m</sup>E

-120.0000° <sup>39.1250°</sup>

