




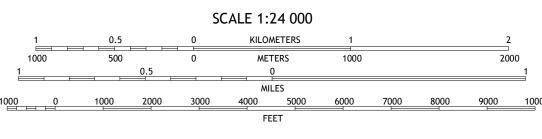
Public Land Survey System......BLM, 2018
Wetlands.....FWS National Wetlands Inventory Not Available

Produced by the United States Geological Survey



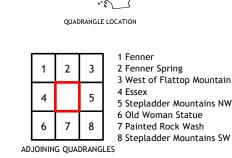
PU

Grid Zone Designation



CONTOUR INTERVAL 40 FEET NORTH AMERICAN VERTICAL DATUM OF 1988

This map was produced to conform with the National Geospatial Program US Topo Product Standard, 2011. A metadata file associated with this product is draft version 0.6.18



ROAD CLASSIFICATION

US Route

Secondary Hwy

Interstate Route

Local Road

State Route

4WD