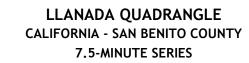
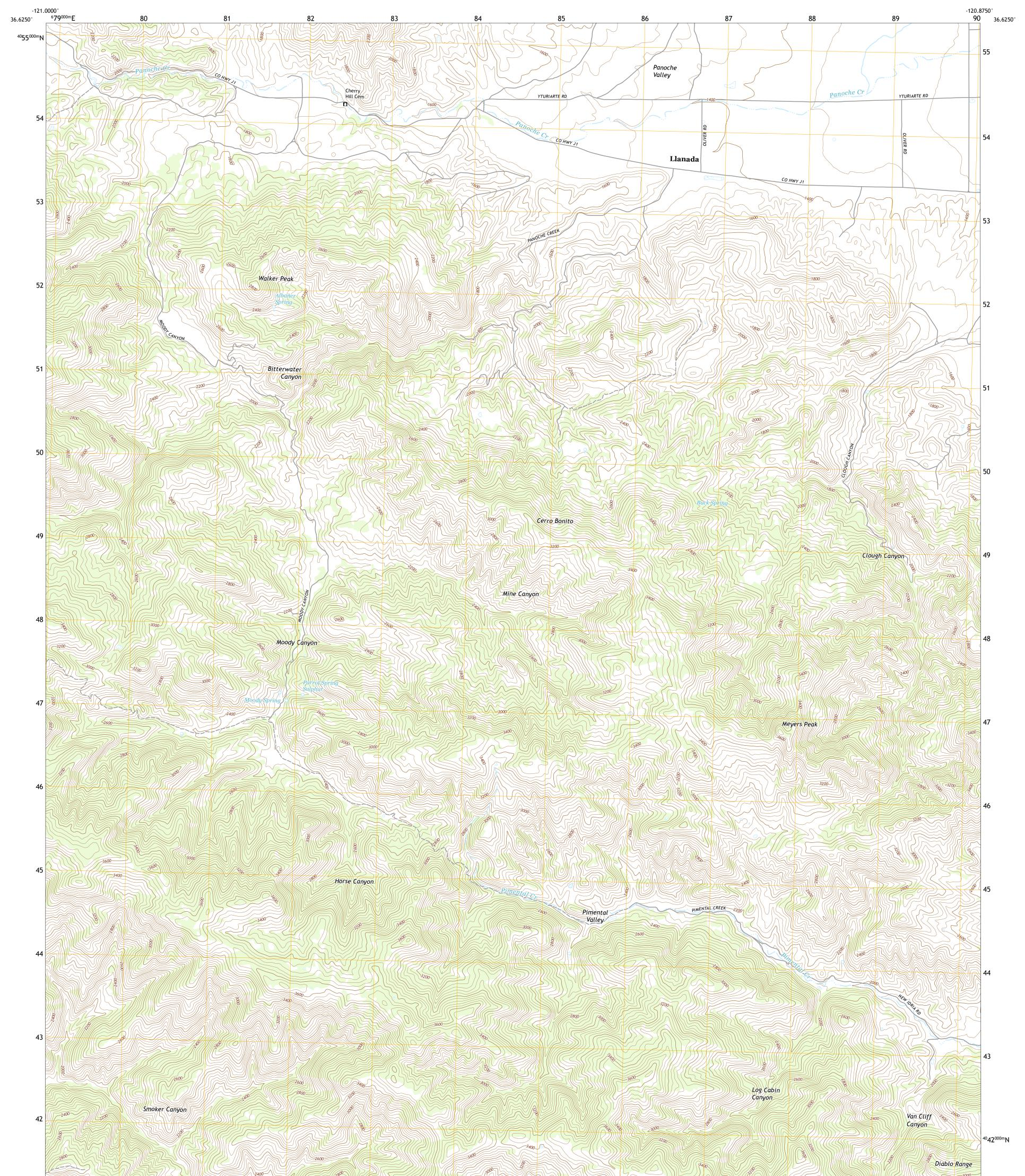


U.S. DEPARTMENT OF THE INTERIOR

U.S. GEOLOGICAL SURVEY

The National Map US Topo








Produced by the United States Geological Survey North American Datum of 1983 (NAD83) World Geodetic System of 1984 (WGS84). Projection and 1 000-meter grid:Universal Transverse Mercator, Zone 10S This map is not a legal document. Boundaries may be generalized for this map scale. Private lands within government reservations may not be shown. Obtain permission before entering private lands.

Imagery......NAIP, May 2016 - October 2016 Roads......ORIS, 1981 - 2018 Hydrography......GNIS, 1981 - 2018 Contours.....National Hydrography Dataset, 2005 - 2018 Contours.....National Elevation Dataset, 2005 Boundaries.....Multiple sources; see metadata file 2016 - 2017 Public Land Survey System......BLM, 2018 Wetlands......BLM, 2018



NSN. 7643016356891