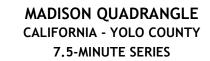
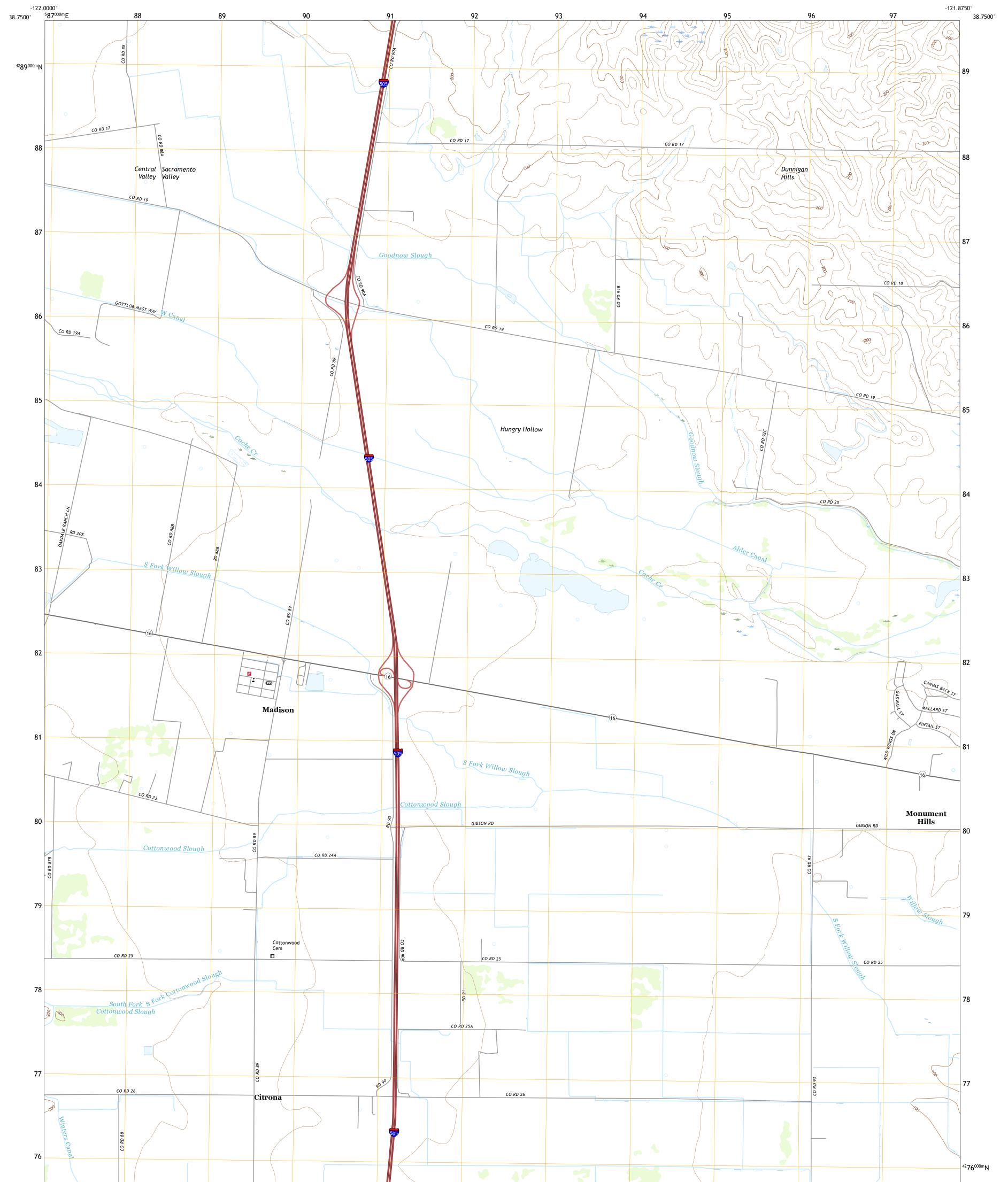


U.S. DEPARTMENT OF THE INTERIOR U.S. GEOLOGICAL SURVEY



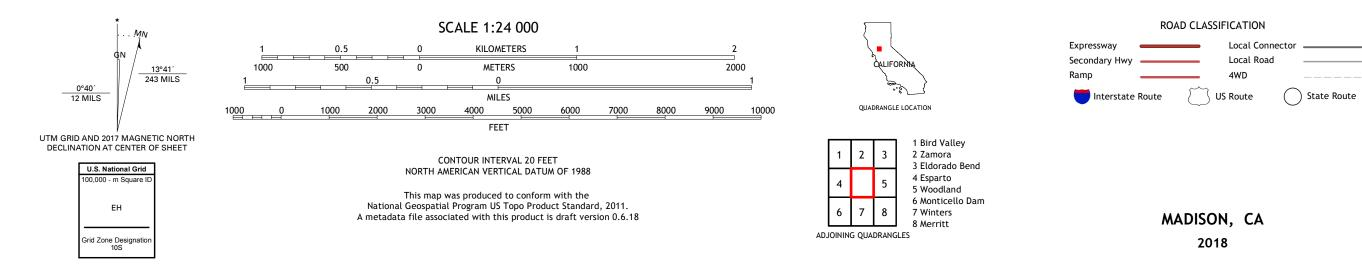






Produced by the United States Geological Survey North American Datum of 1983 (NAD83) World Geodetic System of 1984 (WGS84). Projection and 1 000-meter grid:Universal Transverse Mercator, Zone 10S This map is not a legal document. Boundaries may be generalized for this map scale. Private lands within government reservations may not be shown. Obtain permission before entering private lands.

Imagery......NAIP, July 2016 - October 2016Roads......U.S.CensusNames......GNIS, 1981 - 2018Hydrography.....National Hydrography Dataset, 2003 - 2018Contours.....National Elevation Dataset, 2005Boundaries.....Multiple sources; see metadata file 2016 - 2017Public Land Survey System.....BLM, 2018Wetlands.....FWS National Wetlands Inventory 1982 - 1985



NSN. 7 6 4 3 0 1 6 3 5 6 9 5 9 NGA REF NO. US GSX24 K 2 7 1 7 3