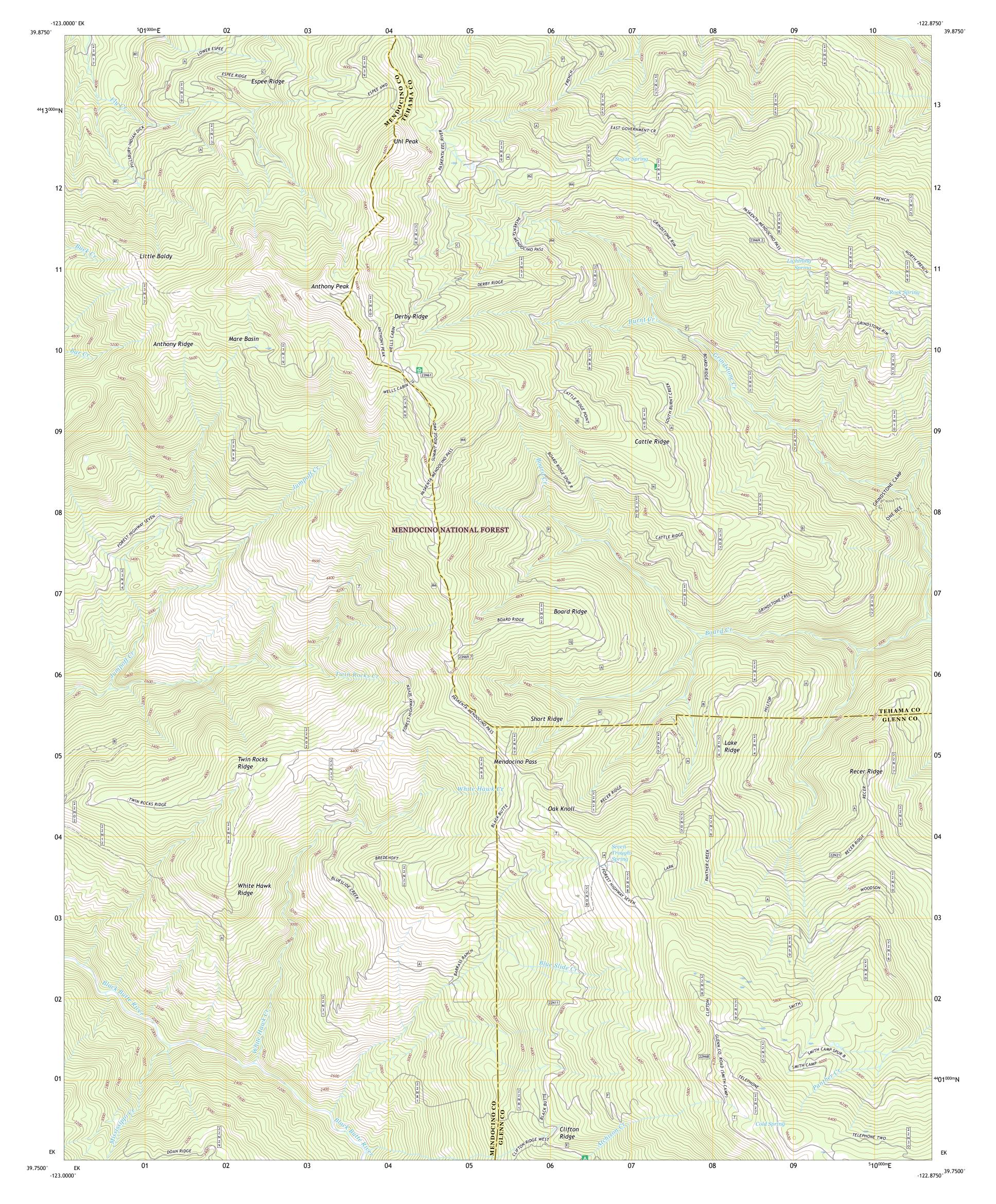


The National Map US Topo

USSEST SEPARCE USSEST

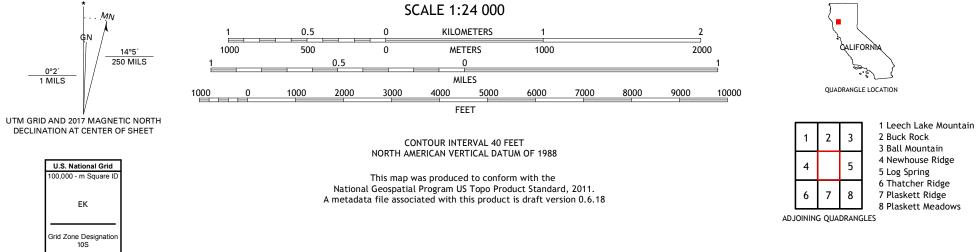
MENDOCINO PASS QUADRANGLE CALIFORNIA 7.5-MINUTE SERIES

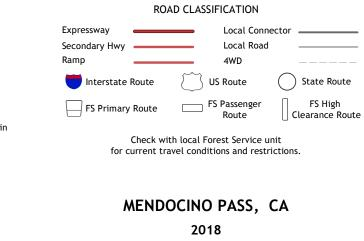


Produced by the United States Geological Survey North American Datum of 1983 (NAD83) World Geodetic System of 1984 (WGS84). Projection and 1 000-meter grid:Universal Transverse Mercator, Zone 10S This map is not a legal document. Boundaries may be generalized for this map scale. Private lands within government reservations may not be shown. Obtain permission before entering private lands.

Imagery......NAIP, May 2016 - October 2016 Roads......U.S. Census Bureau, 2018 Roads within US Forest Service Lands.......FSTopo Data with limited Forest Service updates, 2018 Names......GNIS, 1981 - 2017 Hydrography......Sational Hydrography Dataset, 2003 - 2017 Contours.....National Elevation Dataset, 2001 Boundaries.....Multiple sources; see metadata file 2015 Public Land Survey System.......BLM, 2018 Wetlands.....FWS National Wetlands Inventory 1972 - 1976

_____0°2′____ 1 MILS





NSN. 7 6 4 3 0 1 6 3 5 7 0 2 4 NGA REF NO. US GS X 2 4 K 7 0 8 7 0