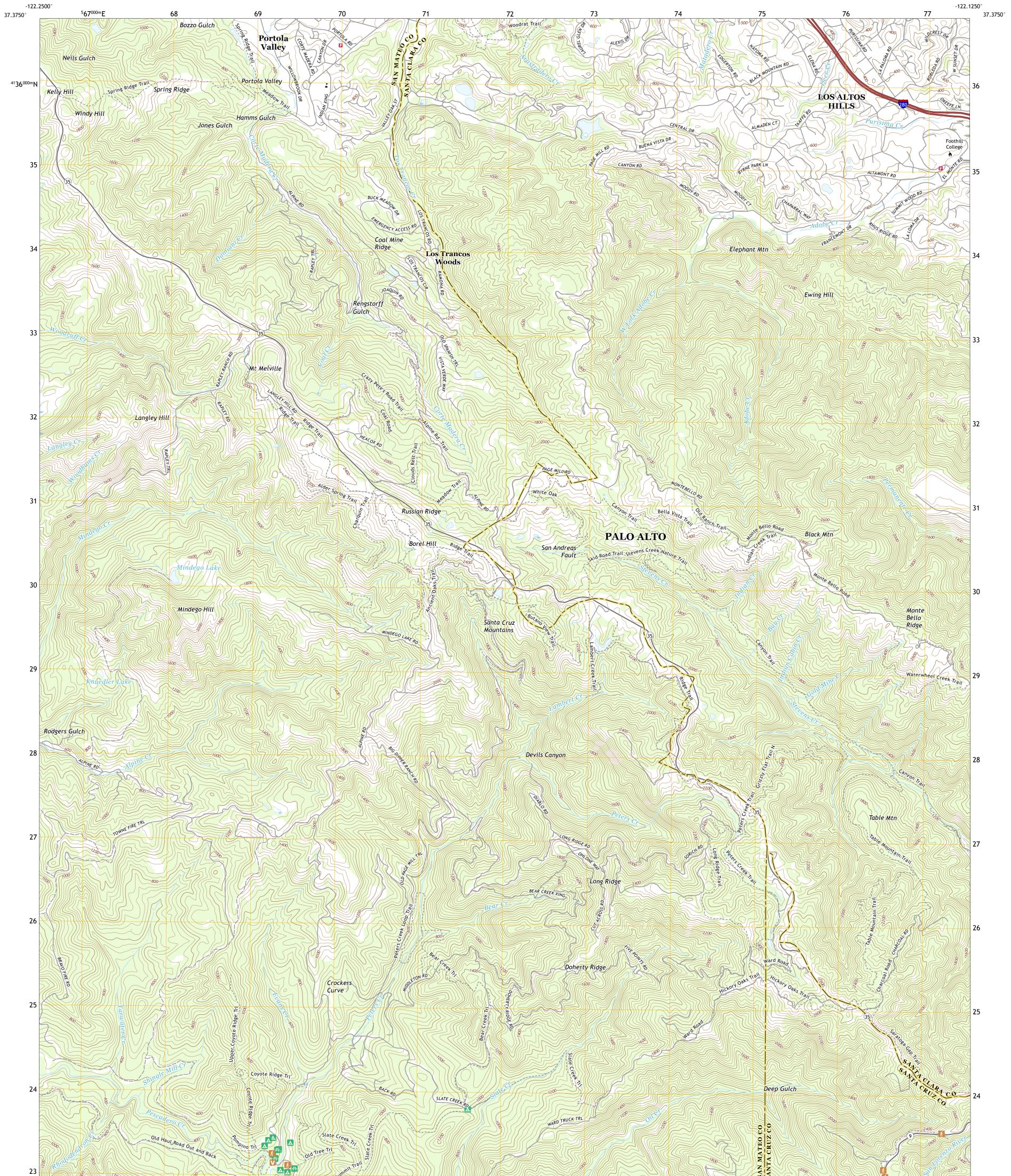
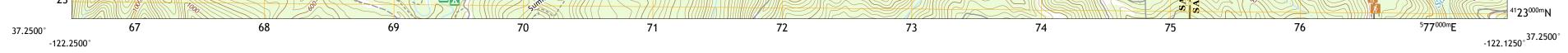


U.S. DEPARTMENT OF THE INTERIOR U.S. GEOLOGICAL SURVEY



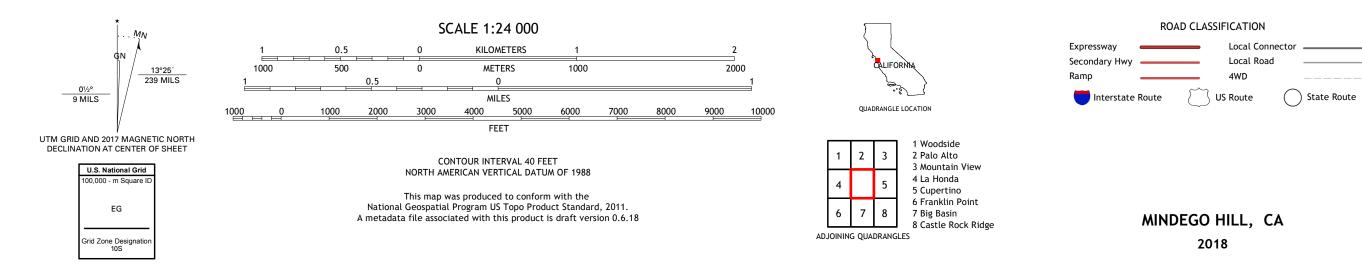
MINDEGO HILL QUADRANGLE CALIFORNIA 7.5-MINUTE SERIES





Produced by the United States Geological Survey North American Datum of 1983 (NAD83) World Geodetic System of 1984 (WGS84). Projection and 1 000-meter grid:Universal Transverse Mercator, Zone 10S This map is not a legal document. Boundaries may be generalized for this map scale. Private lands within government reservations may not be shown. Obtain permission before entering private lands.

Imagery......NAIP, May 2016 - October 2016 Roads......ORIS, 1981 - 2018 Hydrography......GNIS, 1981 - 2018 Hydrography......National Hydrography Dataset, 2001 - 2018 Contours.....National Elevation Dataset, 1999 - 2012 Boundaries.....Multiple sources; see metadata file 2016 - 2017 Public Land Survey System......BLM, 2018 Wetlands......BLM, 2019



NSN. 7 6 4 3 0 1 6 3 5 7 0 5 3 NGA REF NO. US GS X 2 4 K 2 9 4 8 4