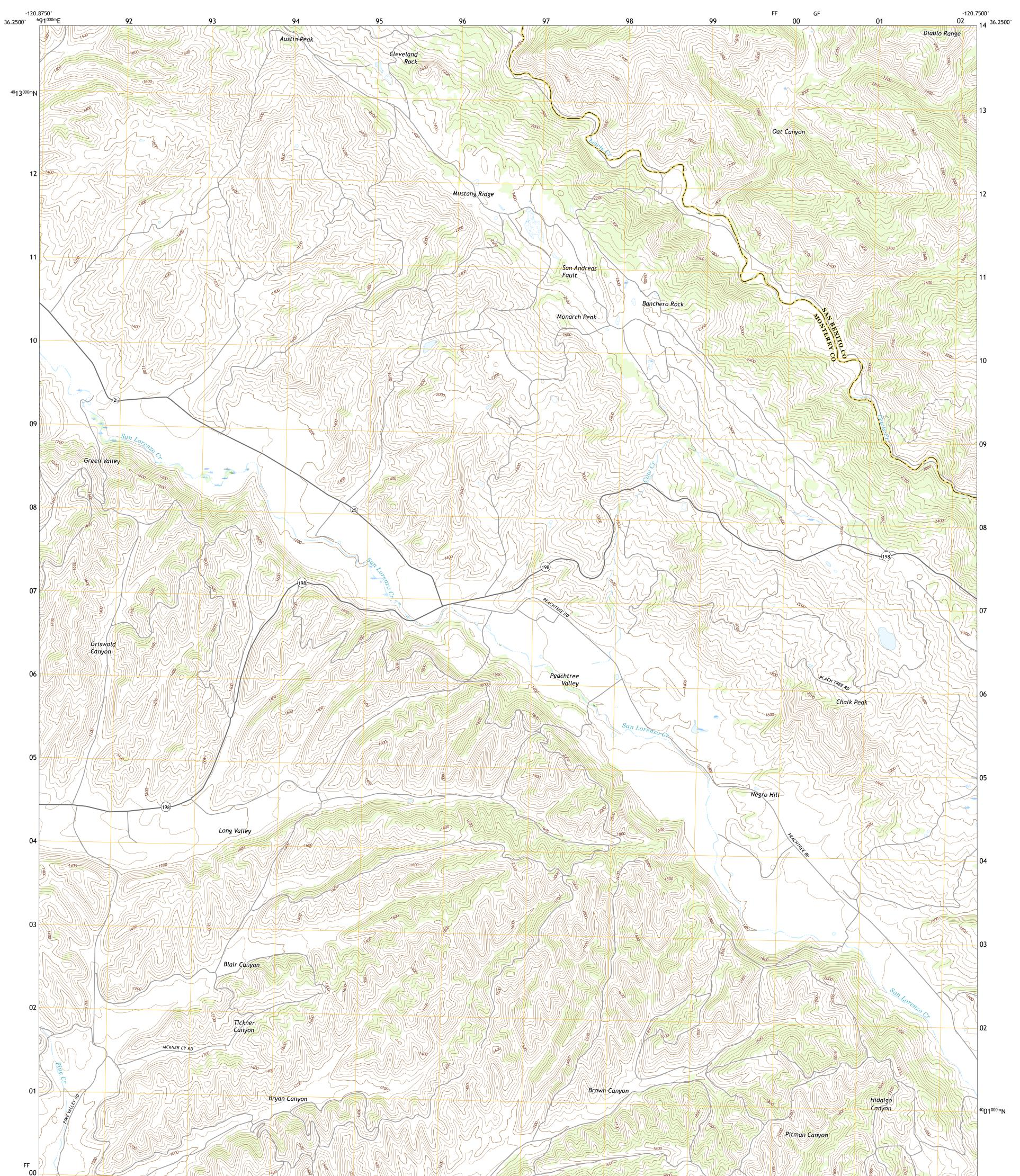



U.S. DEPARTMENT OF THE INTERIOR U.S. GEOLOGICAL SURVEY



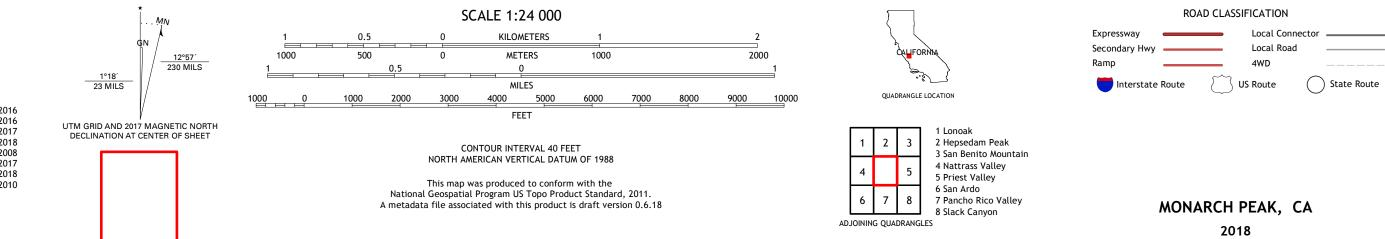
MONARCH PEAK QUADRANGLE CALIFORNIA 7.5-MINUTE SERIES





Produced by the United States Geological Survey North American Datum of 1983 (NAD83) World Geodetic System of 1984 (WGS84). Projection and 1 000-meter grid:Universal Transverse Mercator, Zone 10S This map is not a legal document. Boundaries may be generalized for this map scale. Private lands within government reservations may not be shown. Obtain permission before entering private lands.

Imagery......NAIP, May 2016 - October 2016 Roads......ORIS, 1981 - 2017 Names......GNIS, 1981 - 2017 Hydrography......Rational Hydrography Dataset, 2002 - 2018 Contours.....National Elevation Dataset, 2005 - 2008 Boundaries.....Multiple sources; see metadata file 2016 - 2017 Public Land Survey System.....BLM, 2018 Wetlands......BLM, 2010



NSN. 7643016357074 NGA REF NO. USGSX24 K29815