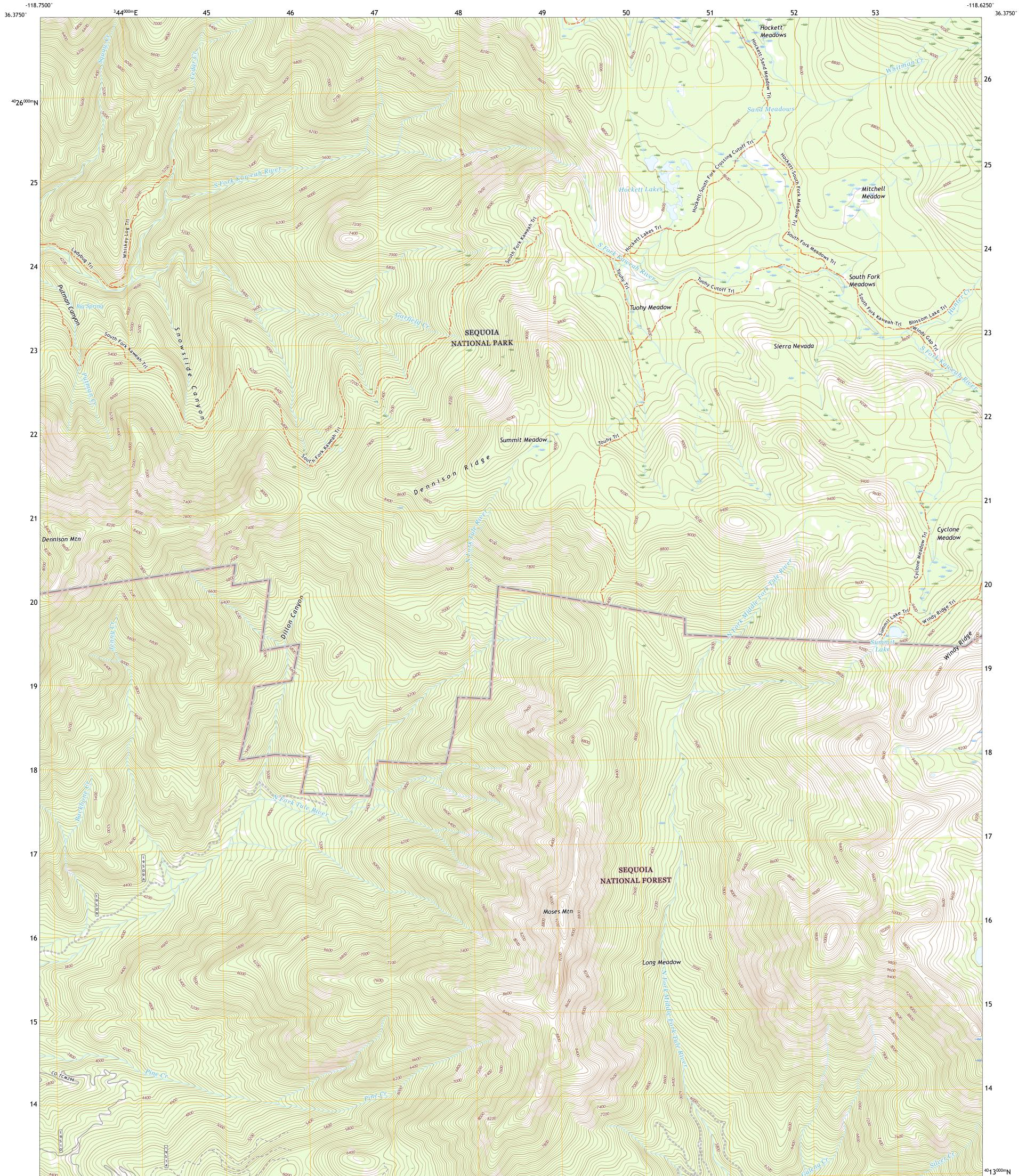


The National Map US Topo

TUTS STOKE

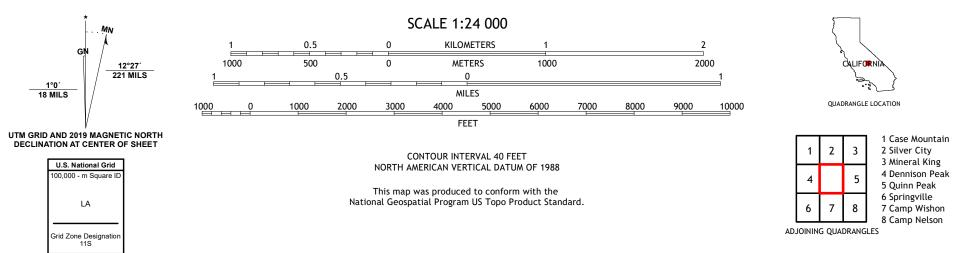
MOSES MOUNTAIN QUADRANGLE CALIFORNIA - TULARE COUNTY 7.5-MINUTE SERIES

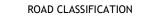


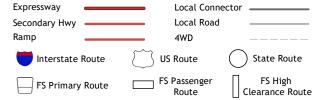


Produced by the United States Geological Survey North American Datum of 1983 (NAD83) World Geodetic System of 1984 (WGS84). Projection and 1 000-meter grid:Universal Transverse Mercator, Zone 115 This map is not a legal document. Boundaries may be generalized for this map scale. Private lands within government reservations may not be shown. Obtain permission before entering private lands.

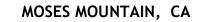
Imagery......NAIP, August 2020 - August 2020 Roads......U.S. Census Bureau, Not Available Roads within US Forest Service Lands.......FSTopo Data with limited Forest Service updates, 2018 Names.......GNIS, 1981 - 2017 Hydrography......National Hydrography Dataset, 2001 - 2020 Contours......National Elevation Dataset, 2001 Boundaries......Multiple sources; see metadata file 2017 - 2021 Public Land Survey System......BLM, 2020 Wetlands......BLM, 2020







Check with local Forest Service unit for current travel conditions and restrictions.



2021