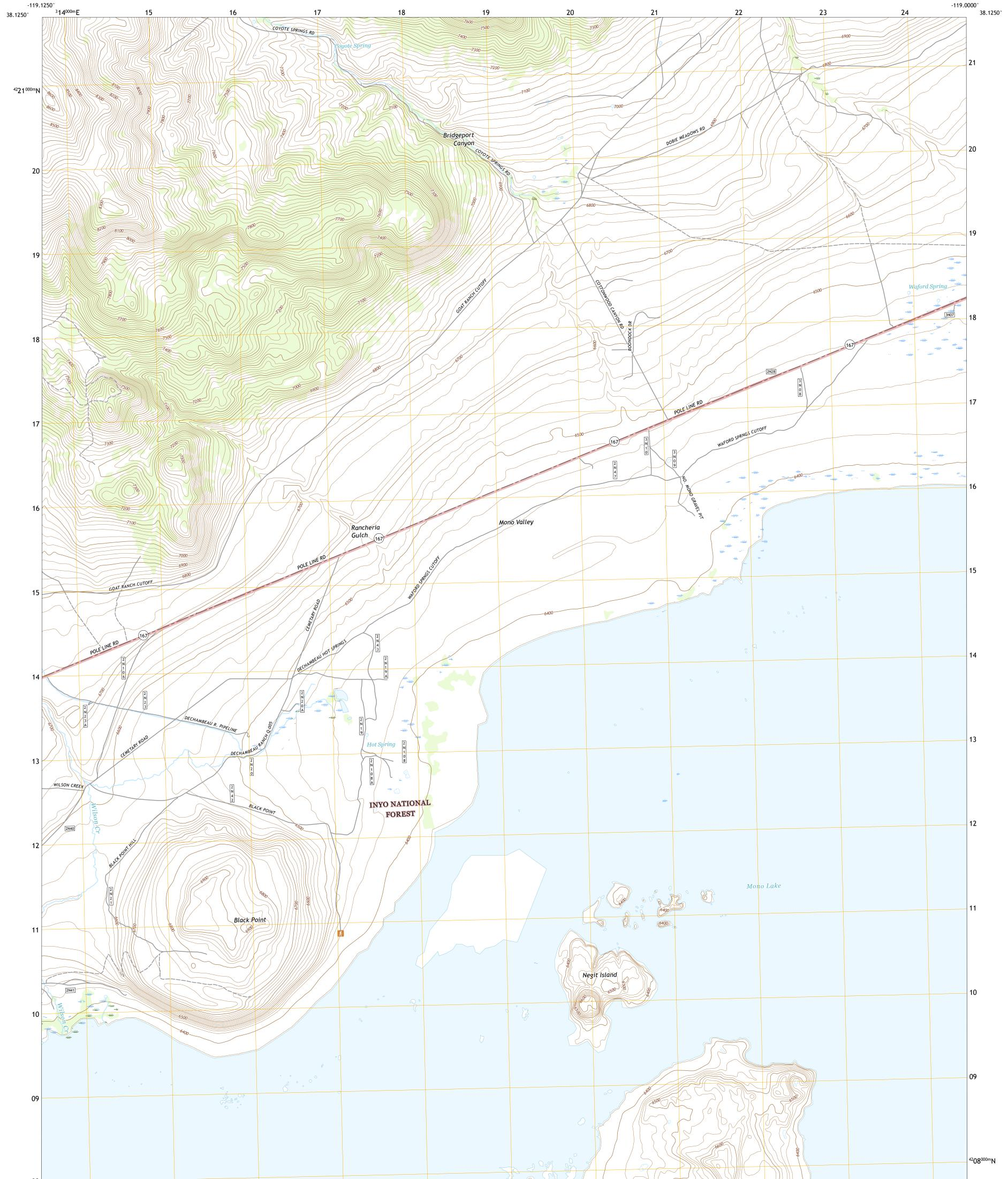


U.S. DEPARTMENT OF THE INTERIOR U.S. GEOLOGICAL SURVEY






NEGIT ISLAND QUADRANGLE CALIFORNIA - MONO COUNTY 7.5-MINUTE SERIES

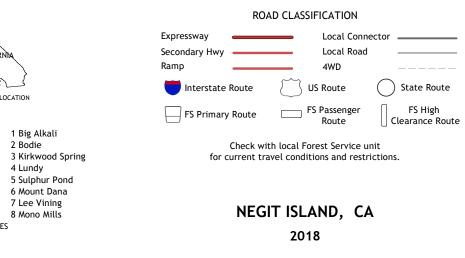




Produced by the United States Geological Survey North American Datum of 1983 (NAD83) World Geodetic System of 1984 (WGS84). Projection and 1 000-meter grid:Universal Transverse Mercator, Zone 11S This map is not a legal document. Boundaries may be generalized for this map scale. Private lands within government reservations may not be shown. Obtain permission before entering private lands.

Imagery......NAIP, June 2016 - October 2016 Roads......U.S. Census Bureau, 2016 Roads within US Forest Service Lands.......FSTopo Data with limited Forest Service updates, 2018 Names......GNIS, 1981 - 2016 Hydrography......GNIS, 1981 - 2016 Hydrography.....National Hydrography Dataset, 2003 - 2018 Contours.....Multiple sources; see metadata file 2016 - 2017 Public Land Survey System.......BLM, 2018 Wetlands......FWS National Wetlands Inventory 1980 - 1985





1 Big Alkali 2 Bodie

7 Lee Vining

8 Mono Mills

