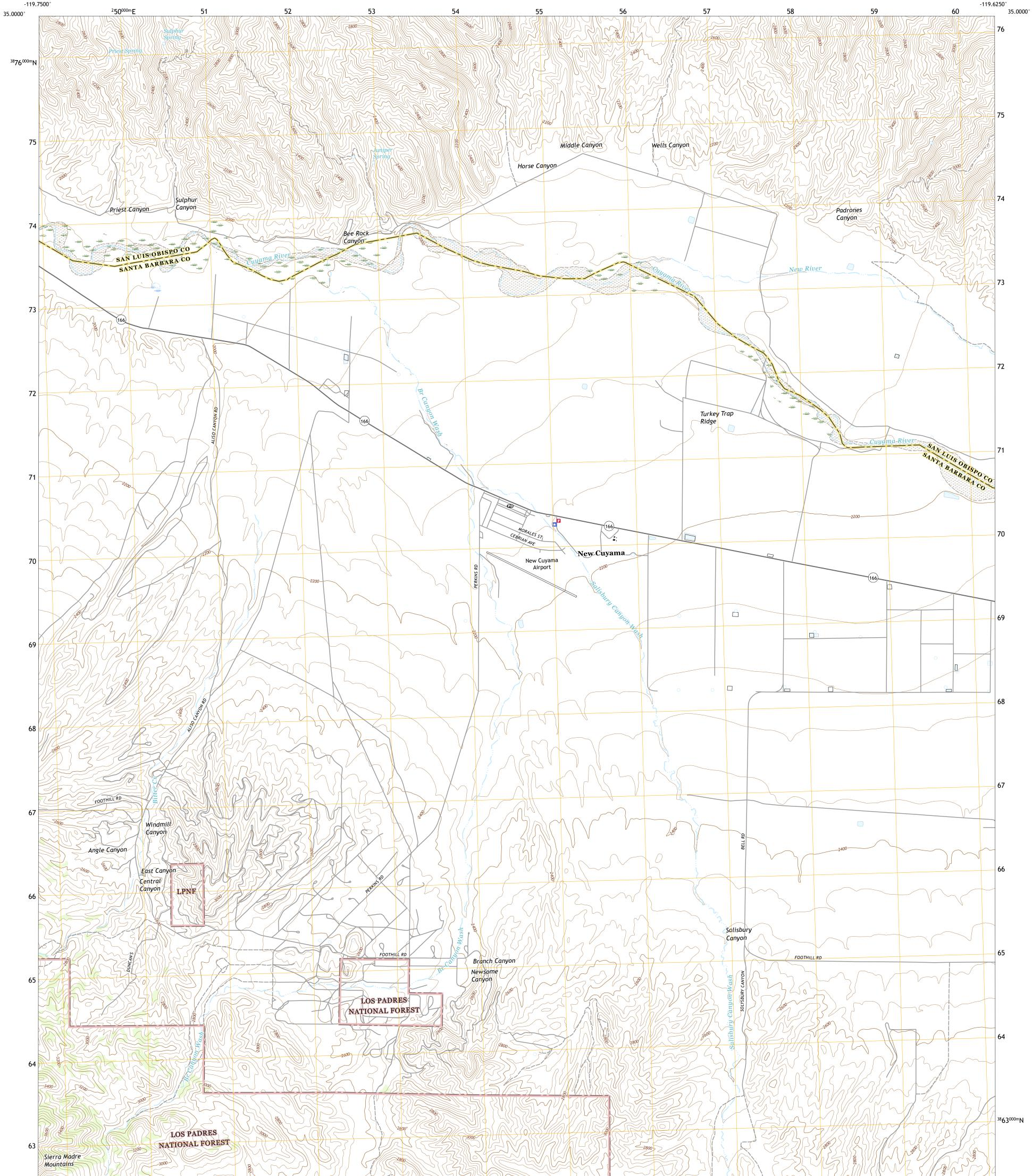


## U.S. DEPARTMENT OF THE INTERIOR U.S. GEOLOGICAL SURVEY



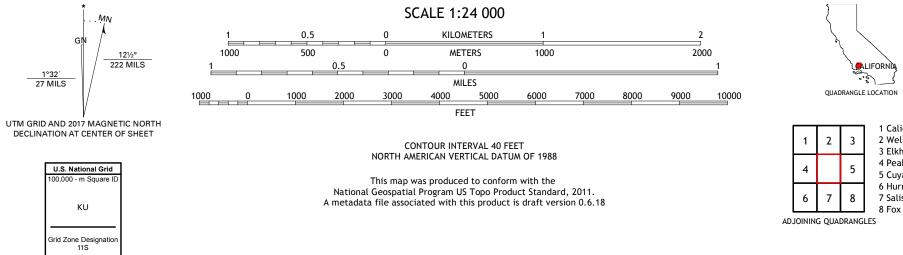
USEST SEPARCE USEST SEPARCE

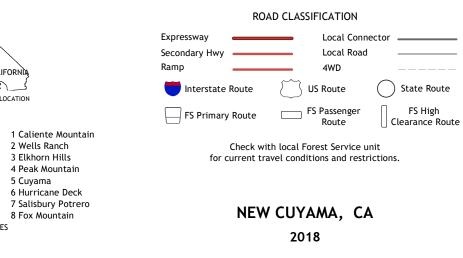
NEW CUYAMA QUADRANGLE CALIFORNIA 7.5-MINUTE SERIES





**Produced by the United States Geological Survey** North American Datum of 1983 (NAD83) World Geodetic System of 1984 (WGS84). Projection and 1 000-meter grid:Universal Transverse Mercator, Zone 11S This map is not a legal document. Boundaries may be generalized for this map scale. Private lands within government reservations may not be shown. Obtain permission before 1°32´ 27 MILS entering private lands. 





LIFORN

3

8

....

## NSN. 7643016357186 NGA REF NO. US GS X 24 K 71040