
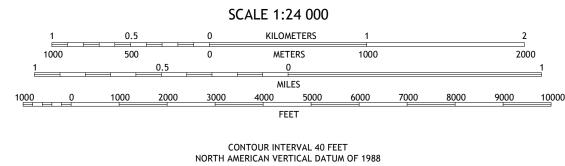


Public Land Survey System..........BLM, 2018
Wetlands......FWS National Wetlands Inventory Not Available

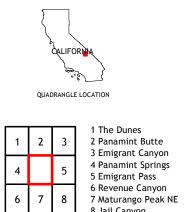


MA

Grid Zone Designation 11S



This map was produced to conform with the National Geospatial Program US Topo Product Standard, 2011. A metadata file associated with this product is draft version 0.6.18



ADJOINING QUADRANGLES

8 Jail Canyon

