
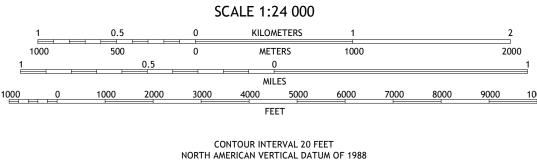


Produced by the United States Geological Survey

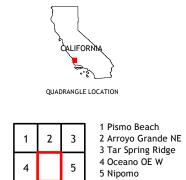


Grid Zone Designation 10S



This map was produced to conform with the National Geospatial Program US Topo Product Standard, 2011.

A metadata file associated with this product is draft version 0.6.18



ADJOINING QUADRANGLES

6 Point Sal 7 Guadalupe

8 Santa Maria