
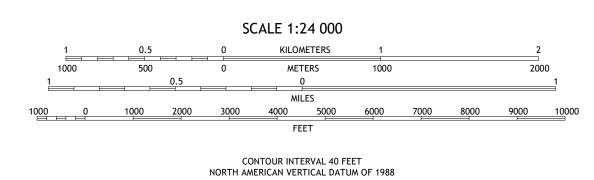


36.6250°

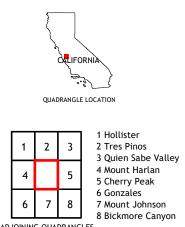
-121.3750°



Grid Zone Designation



This map was produced to conform with the National Geospatial Program US Topo Product Standard.



ADJOINING QUADRANGLES



656000mE

-121.2500° 36.6250°

55

