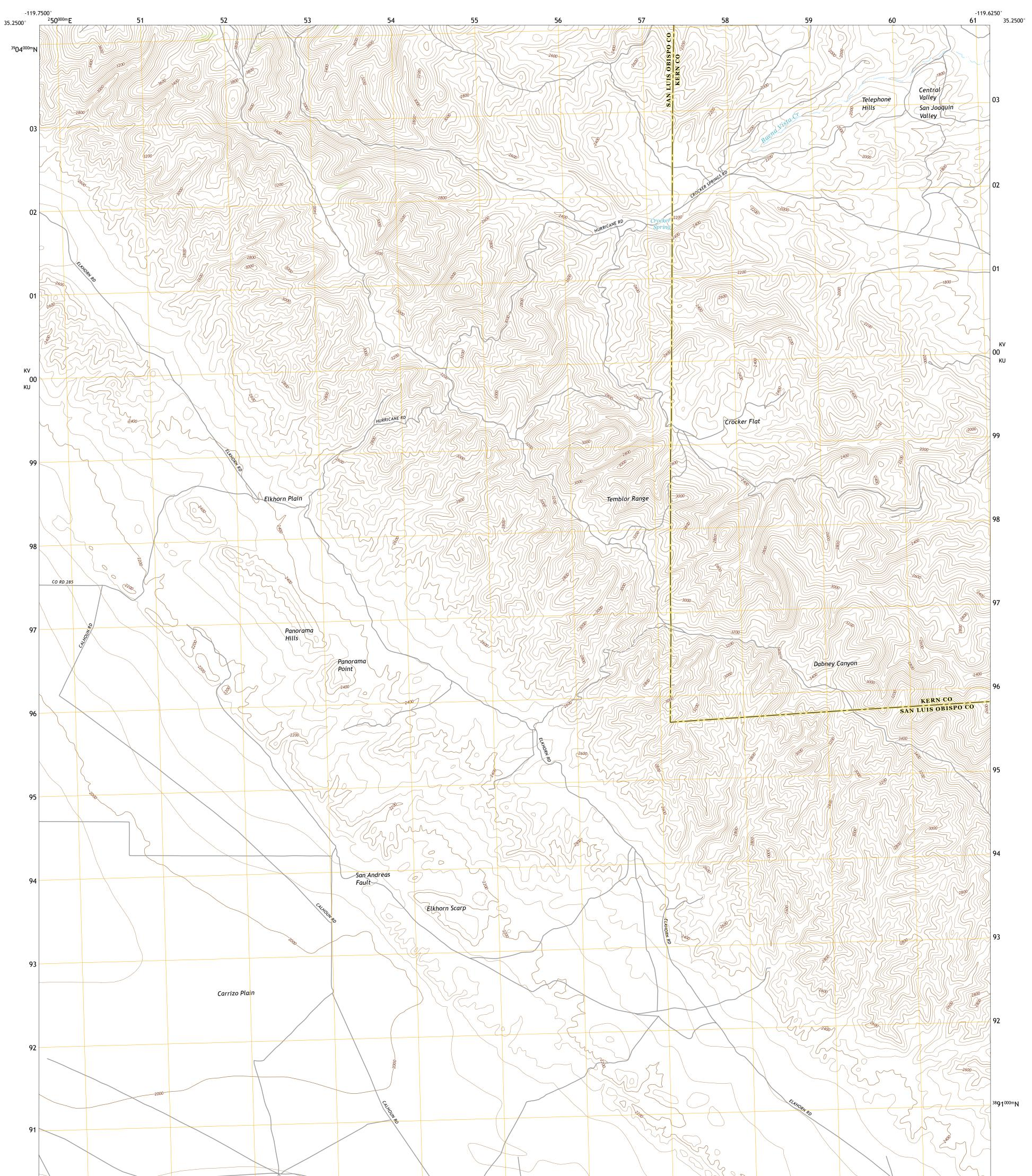
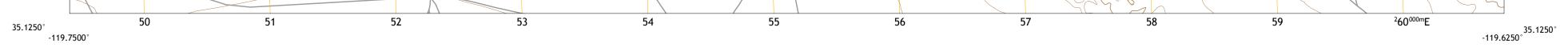


U.S. DEPARTMENT OF THE INTERIOR U.S. GEOLOGICAL SURVEY



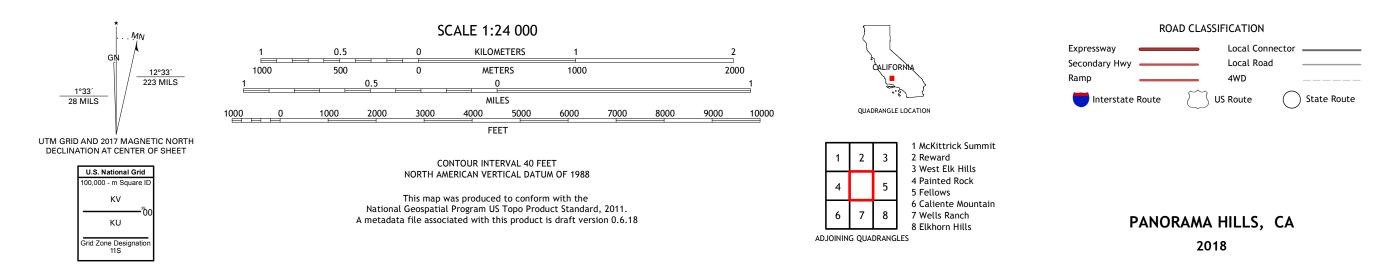
PANORAMA HILLS QUADRANGLE CALIFORNIA 7.5-MINUTE SERIES





Produced by the United States Geological Survey North American Datum of 1983 (NAD83) World Geodetic System of 1984 (WGS84). Projection and 1 000-meter grid:Universal Transverse Mercator, Zone 115 This map is not a legal document. Boundaries may be generalized for this map scale. Private lands within government reservations may not be shown. Obtain permission before entering private lands.

Imagery......NAIP, July 2016 - October 2016 Roads......ORIS, 1981 - 2017 Names......GNIS, 1981 - 2017 Hydrography......Rational Hydrography Dataset, 2006 - 2011 Contours.....National Elevation Dataset, 2009 Boundaries.....Multiple sources; see metadata file 2016 - 2017 Public Land Survey System......BLM, 2018 Wetlands.....BLM, 2018



NSN. 7 6 4 3 0 1 6 3 5 7 3 2 3 NGA REF NO. US GSX 2 4 K 3 4 1 0 2