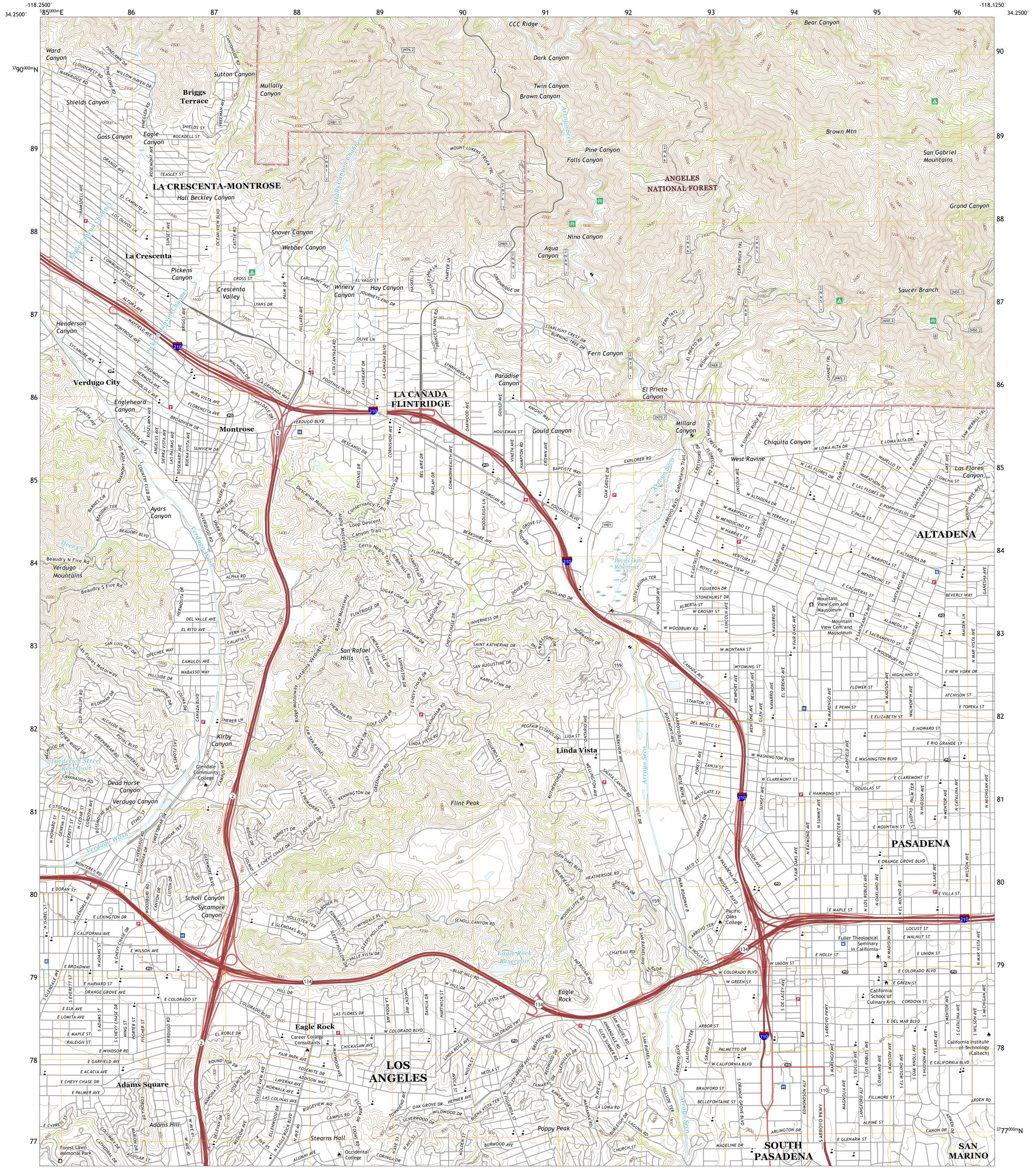





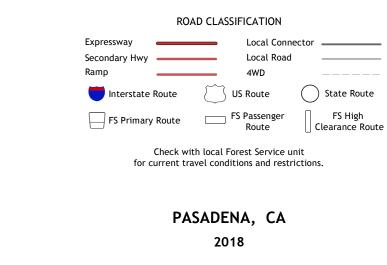
PASADENA QUADRANGLE CALIFORNIA - LOS ANGELES COUNTY 7.5-MINUTE SERIES





Produced by the United States Geological Survey North American Datum of 1983 (NAD83) World Geodetic System of 1984 (WGS84). Projection and GI 1 000-meter grid: Universal Transverse Mercator, Zone 11S This map is not a legal document. Boundaries may be generalized for this map scale. Private lands within government reservations may not be shown. Obtain permission before 0°40′ 12 MILS entering private lands.NAIP, July 2016 - October 2016 Imagery.. Roads.... Roads within US Forest Service Lands.... Names.. ...National Hydrography Dataset, 2001 Hydrography..... Contours.....National Elevation Dataset, 2018 Boundaries.....Multiple sources; see metadata file 2016 - 2017 Public Land Survey System......BLM, 2018





1 Sunland

2 Condor Peak

3 Chilao Flat

5 Mount Wilson

6 Hollywood

7 Los Angeles

8 El Monte

4 Burbank

NSN. 7 6 4 3 0 1 6 3 5 7 3 3 6 NGA REF NO. US GS X 2 4 K 3 4 3 3 5