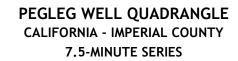
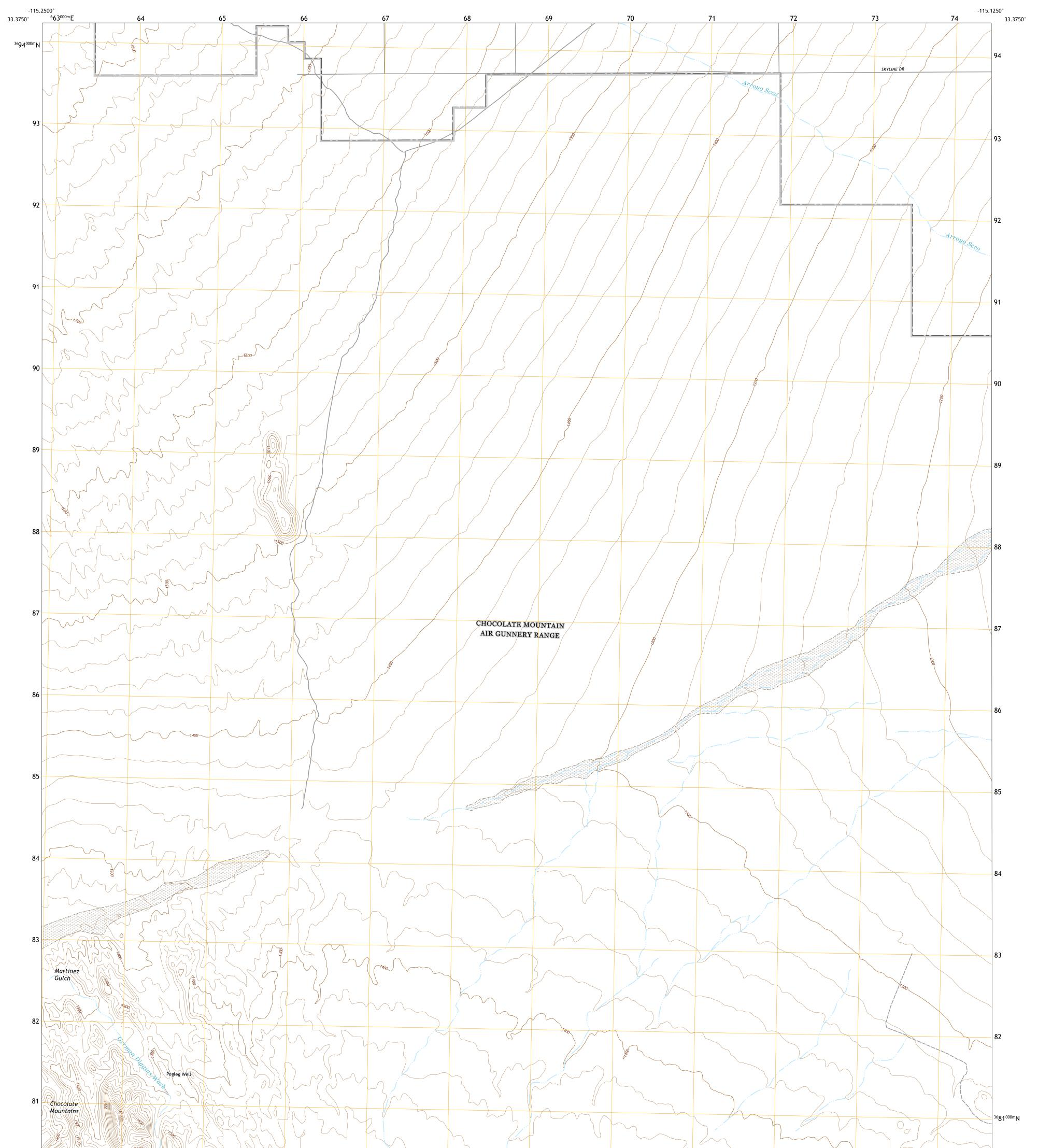



U.S. DEPARTMENT OF THE INTERIOR U.S. GEOLOGICAL SURVEY



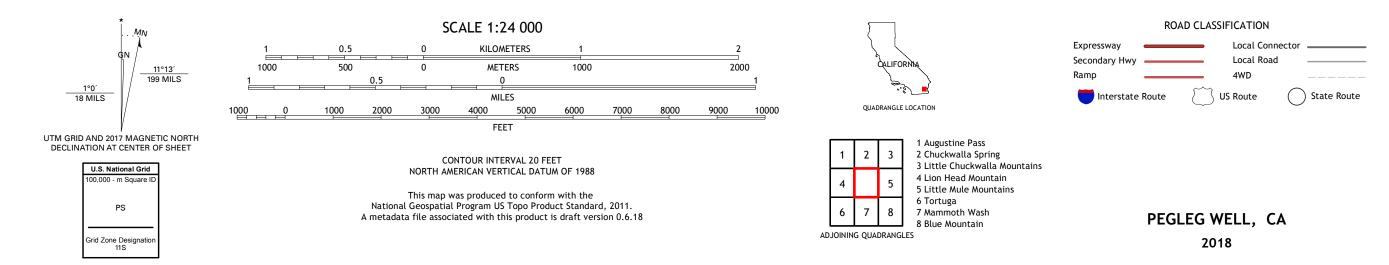






Produced by the United States Geological Survey North American Datum of 1983 (NAD83) World Geodetic System of 1984 (WGS84). Projection and 1 000-meter grid:Universal Transverse Mercator, Zone 11S This map is not a legal document. Boundaries may be generalized for this map scale. Private lands within government reservations may not be shown. Obtain permission before entering private lands.

Imagery......NAIP, April 2016 - October 2016 Roads.......NAIP, April 2016 - October 2016 Names...........GNIS, 1981 - 2017 Hydrography.......GNIS, 1981 - 2017 Contours......National Hydrography Dataset, 2002 - 2015 Contours......National Elevation Dataset, 2005 Boundaries......Multiple sources; see metadata file 2016 - 2017 Public Land Survey System.......BLM, 2018 Wetlands......BLM, 2018



NSN. 7643016357352 NGA REF NO. USGSX24K34634