
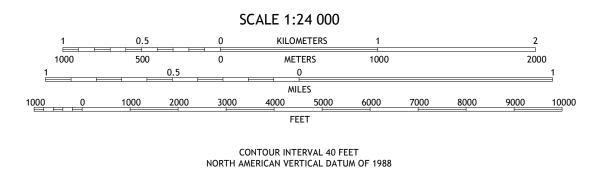


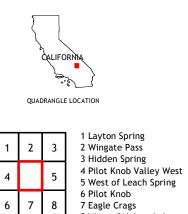
Public Land Survey System..........BLM, 2018
Wetlands.....FWS National Wetlands Inventory 1983



Grid Zone Designation



This map was produced to conform with the National Geospatial Program US Topo Product Standard, 2011. A metadata file associated with this product is draft version 0.6.18



ADJOINING QUADRANGLES

8 West of Nelson Lake

