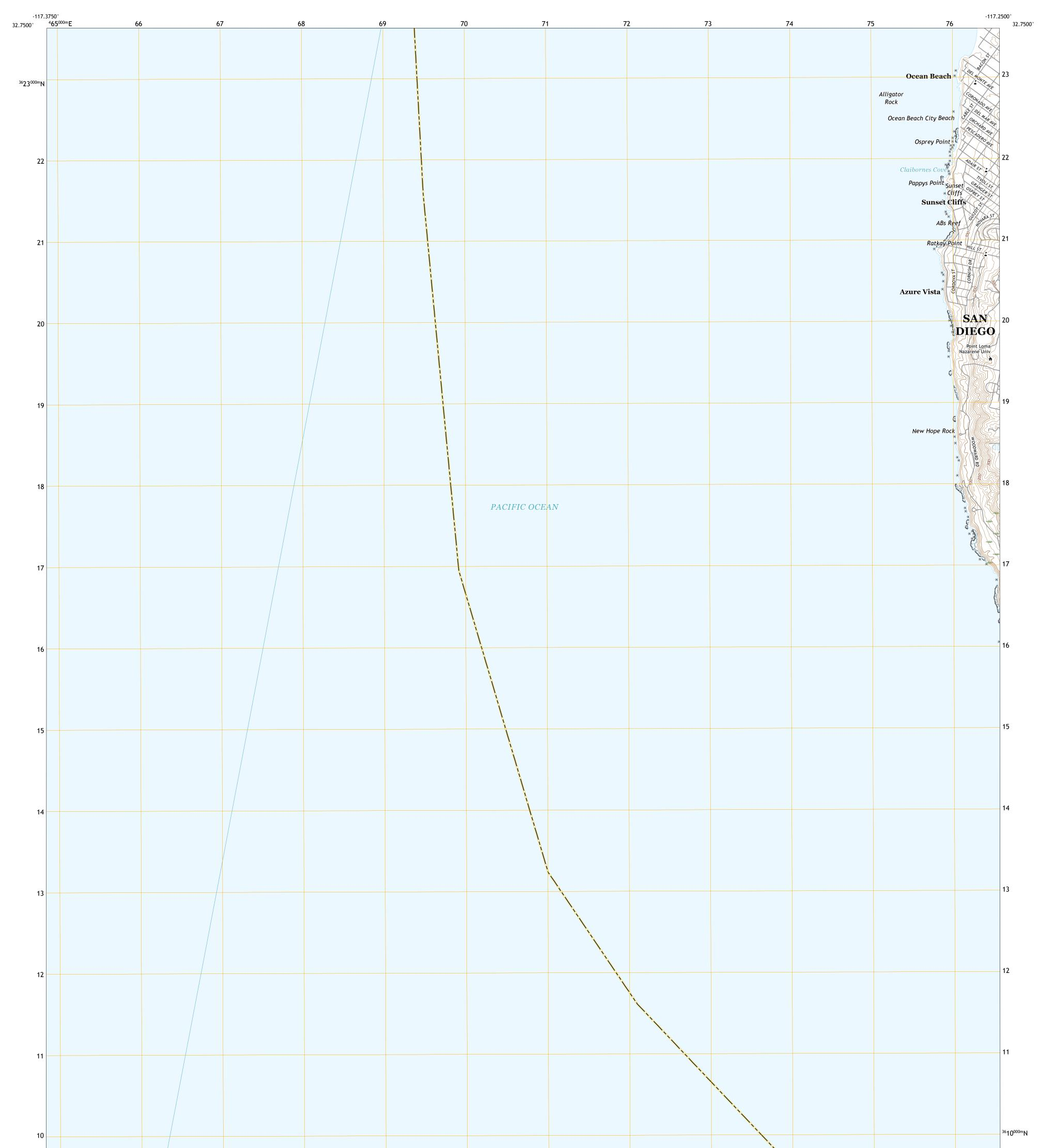
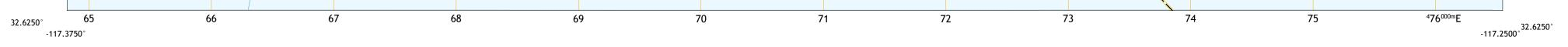
POINT LOMA OE W QUADRANGLE CALIFORNIA - SAN DIEGO COUNTY 7.5-MINUTE SERIES



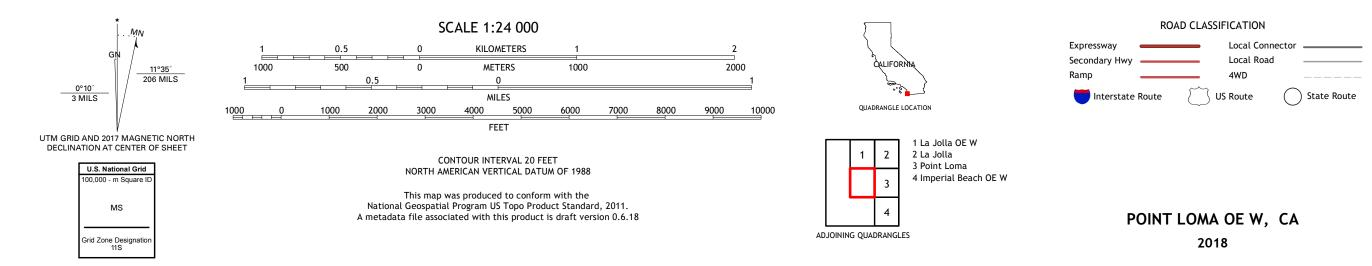






Produced by the United States Geological Survey North American Datum of 1983 (NAD83) World Geodetic System of 1984 (WGS84). Projection and 1 000-meter grid:Universal Transverse Mercator, Zone 11S This map is not a legal document. Boundaries may be generalized for this map scale. Private lands within government reservations may not be shown. Obtain permission before entering private lands.

Imagery......NAIP, August 2016 - October 2016 Roads......U.S. Census Bureau, 2016 Names......GNIS, 1981 - 2006 Hydrography......GNIS, 1981 - 2006 Contours.....National Hydrography Dataset, 2001 - 2016 Contours.....National Elevation Dataset, 2016 Boundaries.....Multiple sources; see metadata file 2016 - 2017 Public Land Survey System......BLM, 2018 Wetlands......BWS National Wetlands Inventory 1994 - 2002



NSN. 7 6 4 3 0 1 6 3 5 7 4 2 6 NGA REF NO. US GS X 2 4 K 7 6 3 4 8