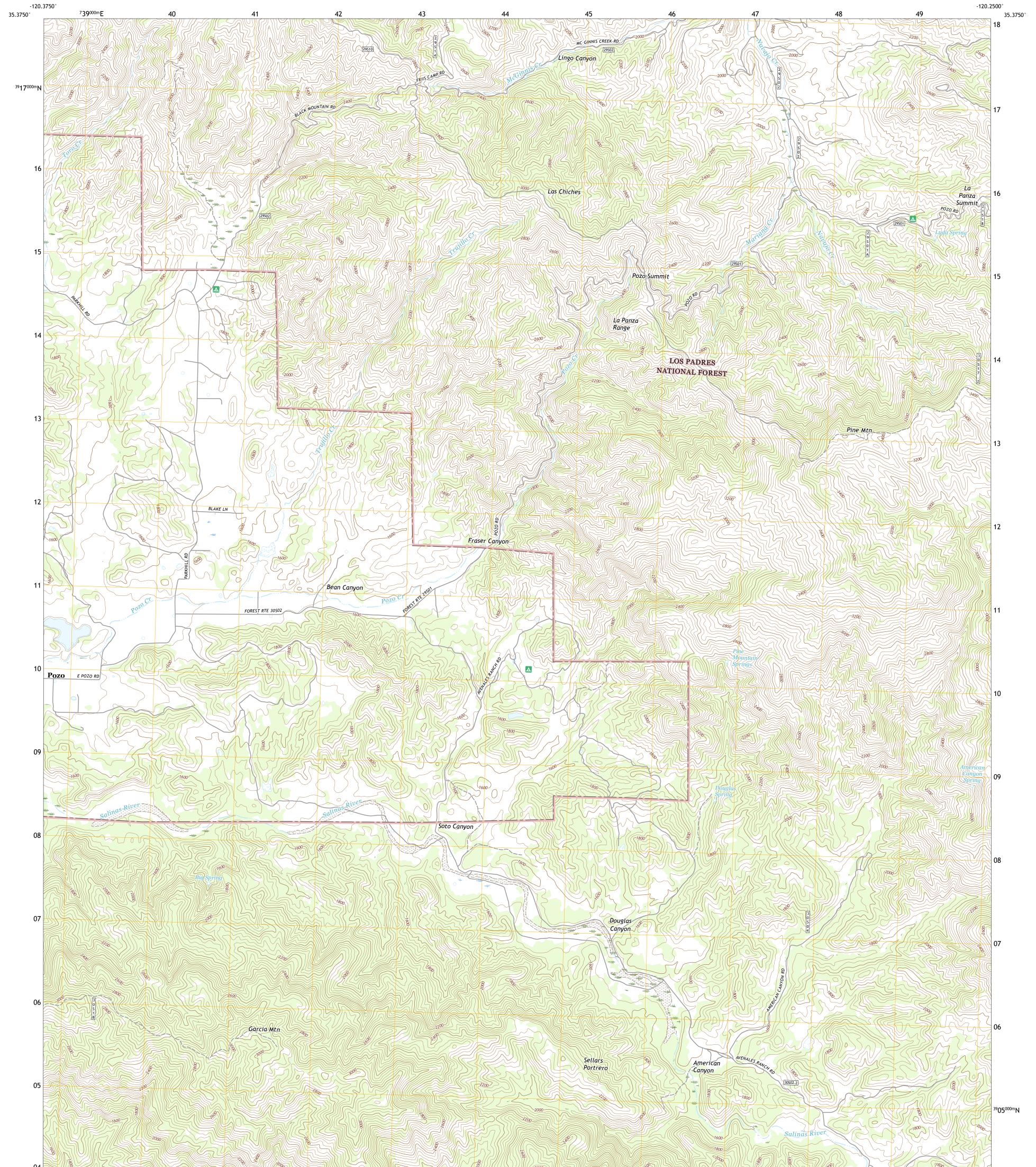


U.S. DEPARTMENT OF THE INTERIOR U.S. GEOLOGICAL SURVEY



ULS SPACE

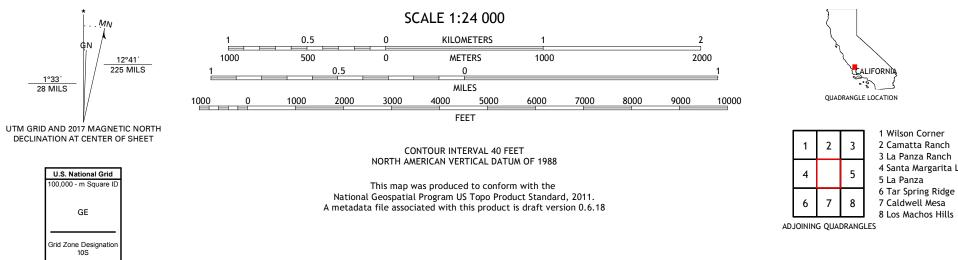
POZO SUMMIT QUADRANGLE CALIFORNIA - SAN LUIS OBISPO COUNTY 7.5-MINUTE SERIES

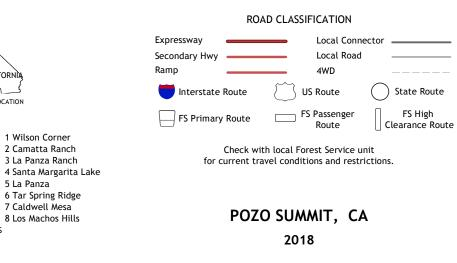




Produced by the United States Geological Survey North American Datum of 1983 (NAD83) World Geodetic System of 1984 (WGS84). Projection and 1 000-meter grid:Universal Transverse Mercator, Zone 10S This map is not a legal document. Boundaries may be generalized for this map scale. Private lands within government reservations may not be shown. Obtain permission before entering private lands.

```
Imagery......NAIP, June 2016 - October 2016
Roads......U.S. Census Bureau, 2016
Roads within US Forest Service Lands.......FSTopo Data
with limited Forest Service updates, 2018
Names......GNIS, 1981 - 2017
Hydrography.....National Hydrography Dataset, 2001 - 2018
Contours.....National Elevation Dataset, 2005
Boundaries.....Multiple sources; see metadata file 2015
Public Land Survey System......BLM, 2018
Wetlands......BLM, 2005
```





NSN. 7 6 4 3 0 1 6 3 5 7 4 5 2 NGA REF NO. US GS X 2 4 K 7 1 2 9 6