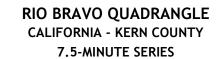
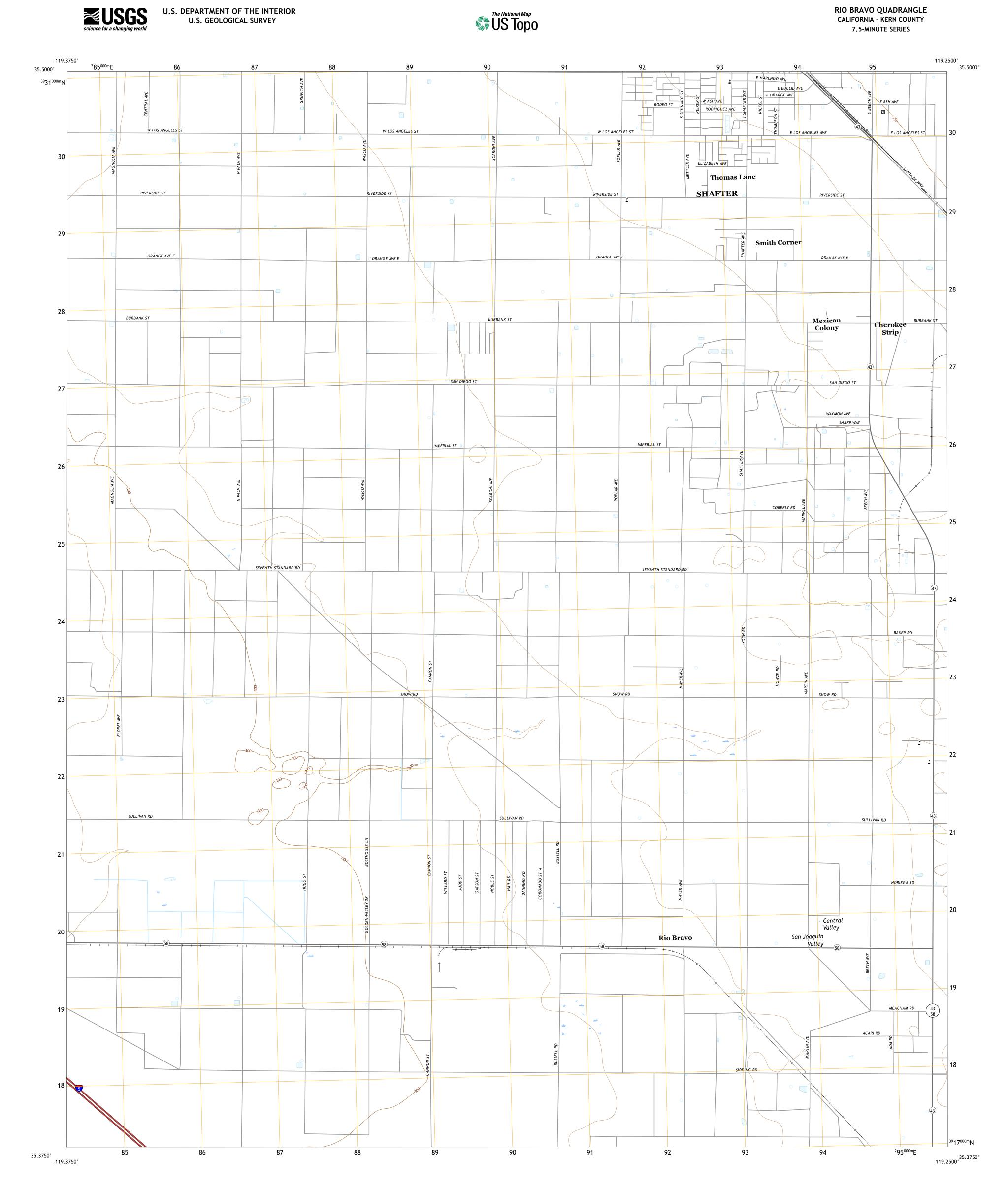
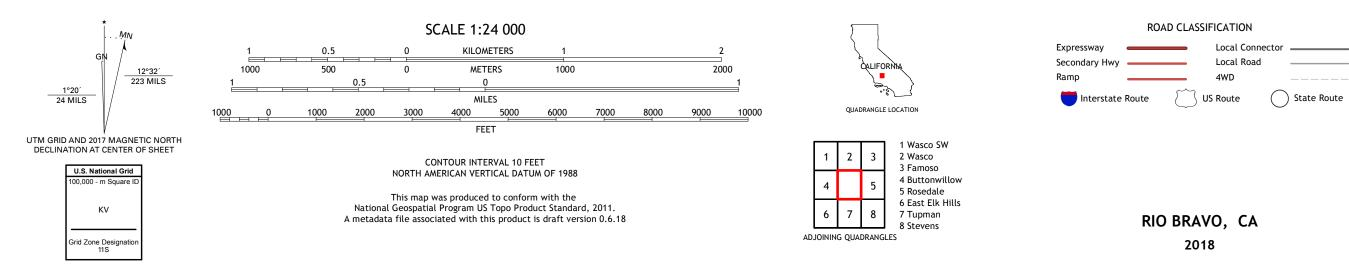
The National Map US Topo





Produced by the United States Geological Survey North American Datum of 1983 (NAD83) World Geodetic System of 1984 (WGS84). Projection and 1 000-meter grid:Universal Transverse Mercator, Zone 11S This map is not a legal document. Boundaries may be generalized for this map scale. Private lands within government reservations may not be shown. Obtain permission before entering private lands.

Imagery.... Roads..... Names.....NAIP, June 2016 - October 2016 U.S. Census Bureau, 2016GNIS, 1981 - 2018



NSN. 7643016357530 NGA REF NO. US GSX24K37969