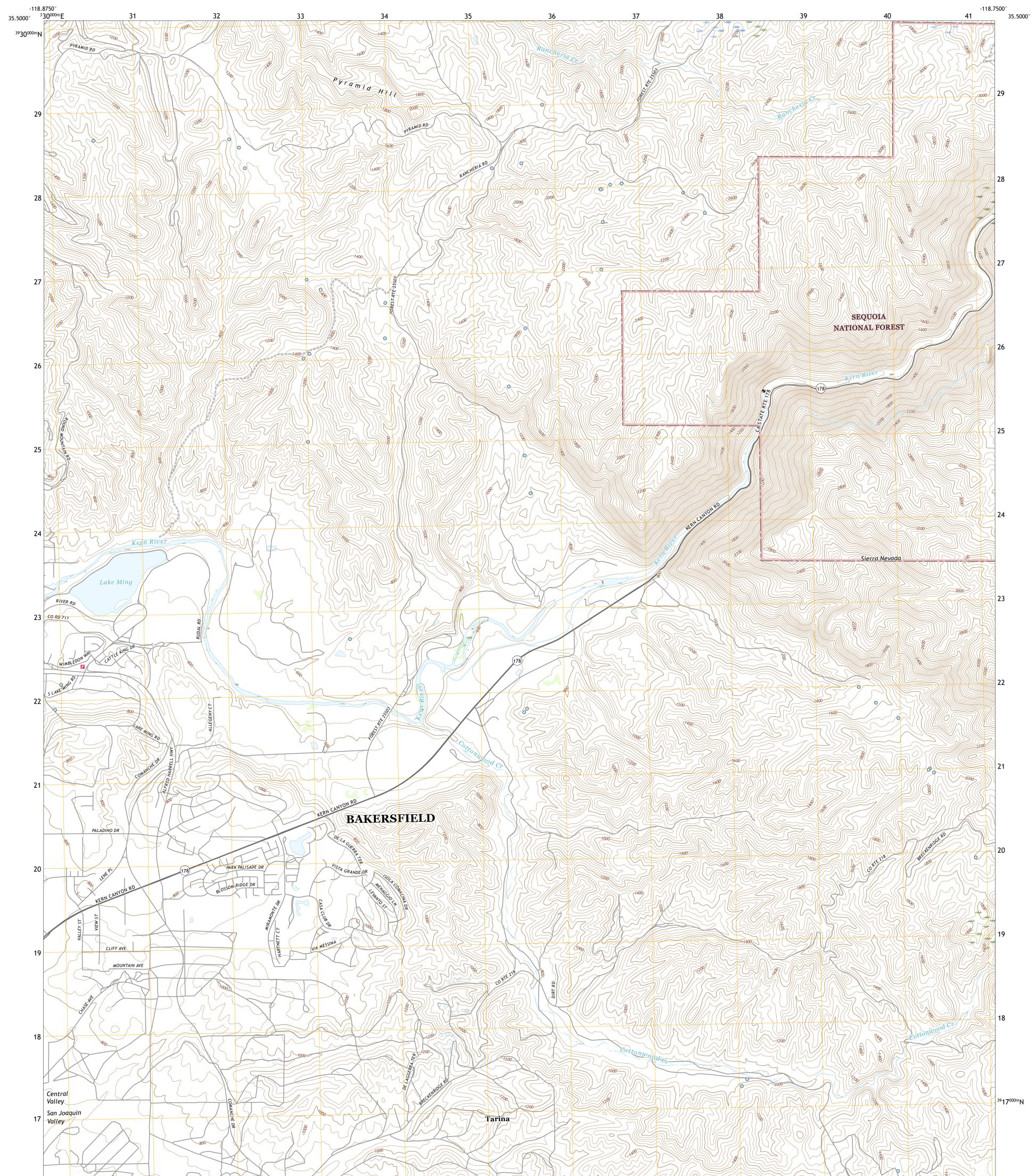


U.S. DEPARTMENT OF THE INTERIOR U.S. GEOLOGICAL SURVEY



USSEST SEPARCE USSEST

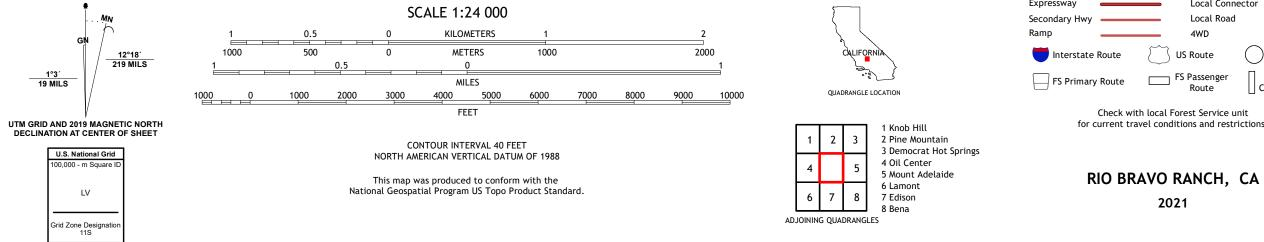
RIO BRAVO RANCH QUADRANGLE CALIFORNIA - KERN COUNTY 7.5-MINUTE SERIES



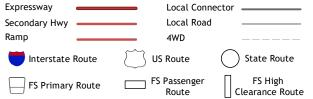


Produced by the United States Geological Survey North American Datum of 1983 (NAD83) World Geodetic System of 1984 (WGS84). Projection and 1 000-meter grid:Universal Transverse Mercator, Zone 11S This map is not a legal document. Boundaries may be generalized for this map scale. Private lands within government reservations may not be shown. Obtain permission before entering private lands.

Imagery......NAIP, June 2020 - June 2020 Roads......U.S. Census Bureau, 2016 - 2018 Roads within US Forest Service Lands.......FSTopo Data



ROAD CLASSIFICATION



Check with local Forest Service unit for current travel conditions and restrictions.

2021