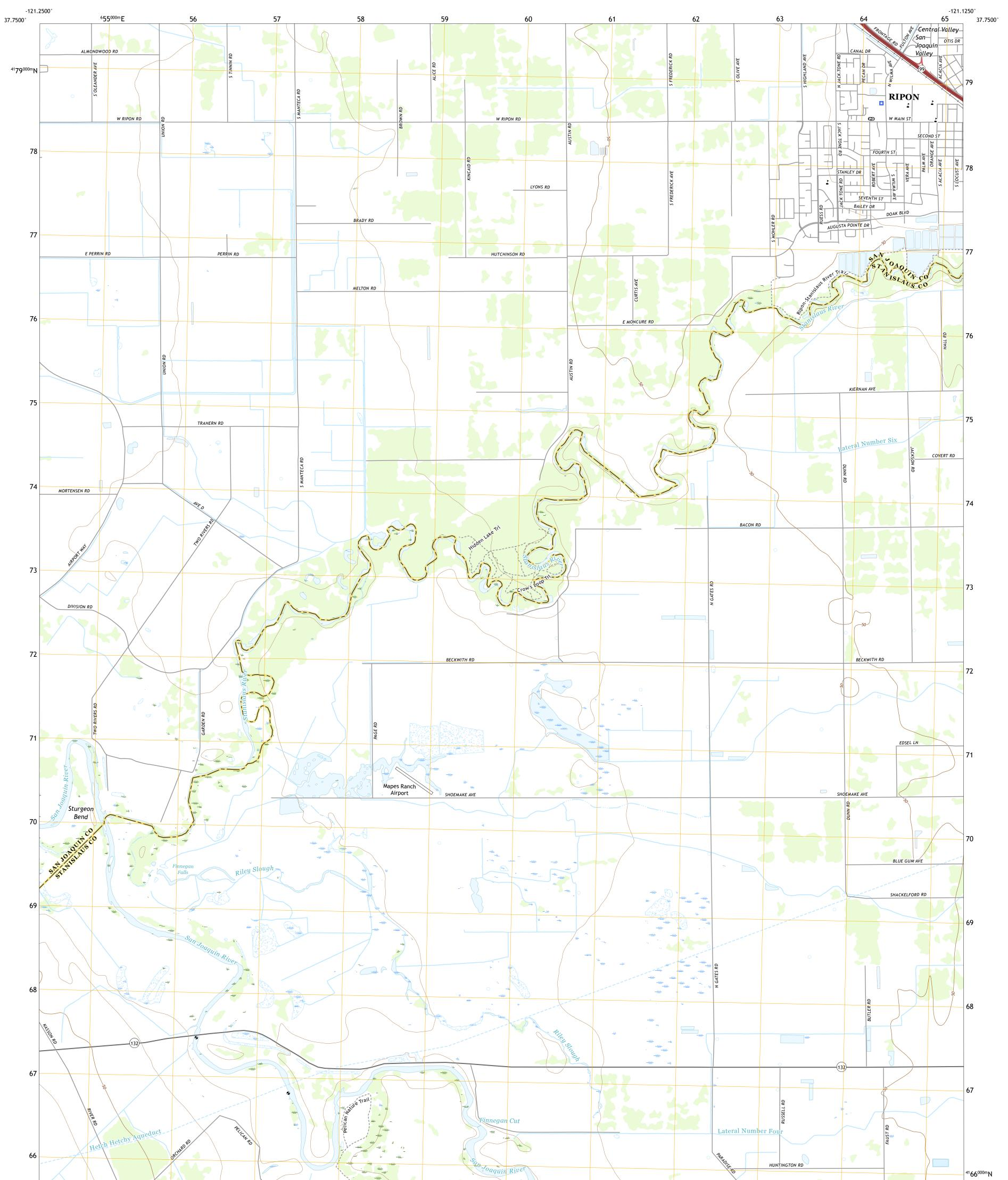
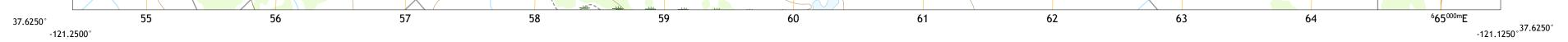


U.S. DEPARTMENT OF THE INTERIOR U.S. GEOLOGICAL SURVEY



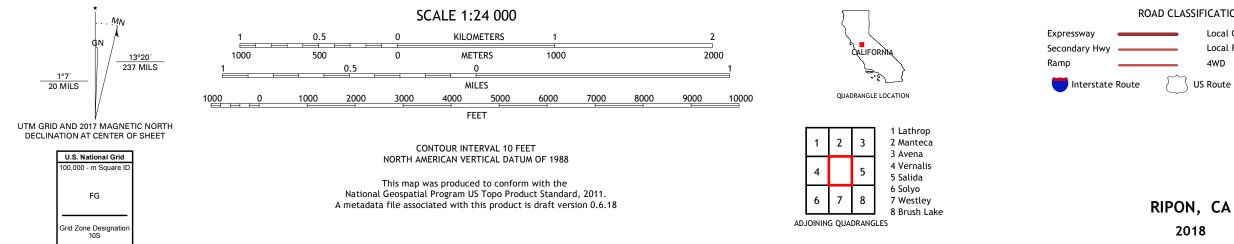
RIPON QUADRANGLE CALIFORNIA 7.5-MINUTE SERIES





Produced by the United States Geological Survey North American Datum of 1983 (NAD83) World Geodetic System of 1984 (WGS84). Projection and 1 000-meter grid:Universal Transverse Mercator, Zone 10S This map is not a legal document. Boundaries may be generalized for this map scale. Private lands within government reservations may not be shown. Obtain permission before entering private lands.

Imagery......NAIP, June 2016 - October 2016Roads......U.S.CensusBureau, 2016Names......GNIS, 1981 - 2018Hydrography.....NationalHydrography Dataset, 2005Contours.....NationalElevation Dataset, 2005 - 2008Boundaries.....Multiple sources; see metadata file 2016 - 2017PublicLandSurveySystem......BLM, 2018Wetlands.....FWSNationalWetlandsInventory1987



ROAD CLASSIFICATION

Local Connector
Local Road
4WD
----te
US Route
State Route

NSN. 7643016357535 NGA REF NO. US GS X 24 K 3 7999