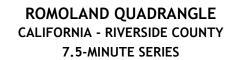
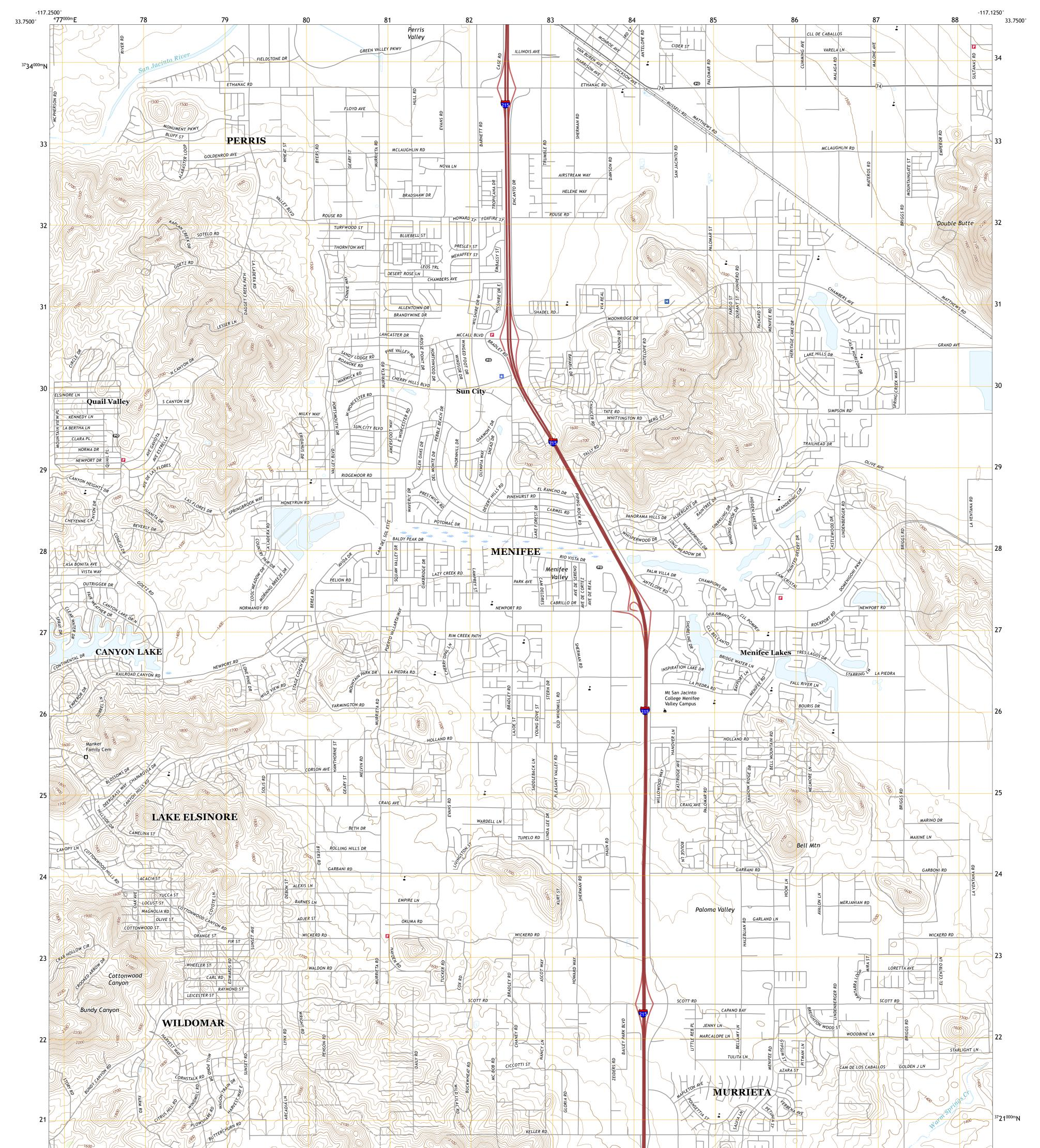


U.S. DEPARTMENT OF THE INTERIOR U.S. GEOLOGICAL SURVEY



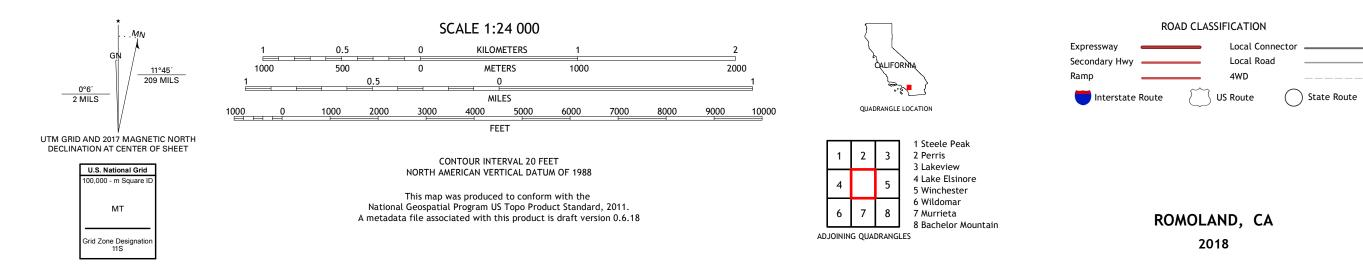






Produced by the United States Geological Survey North American Datum of 1983 (NAD83) World Geodetic System of 1984 (WGS84). Projection and 1 000-meter grid:Universal Transverse Mercator, Zone 11S This map is not a legal document. Boundaries may be generalized for this map scale. Private lands within government reservations may not be shown. Obtain permission before entering private lands.

Imagery... Roads..... ...NAIP, May 2016 - October 2016 Names.... ..National Hydrography Dataset, 2001 - 2018 Hydrography.....National Elevation Dataset, 1999Multiple sources; see metadata file 2016 - 2017 Contours..... Boundaries..... Public Land Survey System.....BLM, 2018FWS Wetlands Wetlands..... National Inventory 1974



##