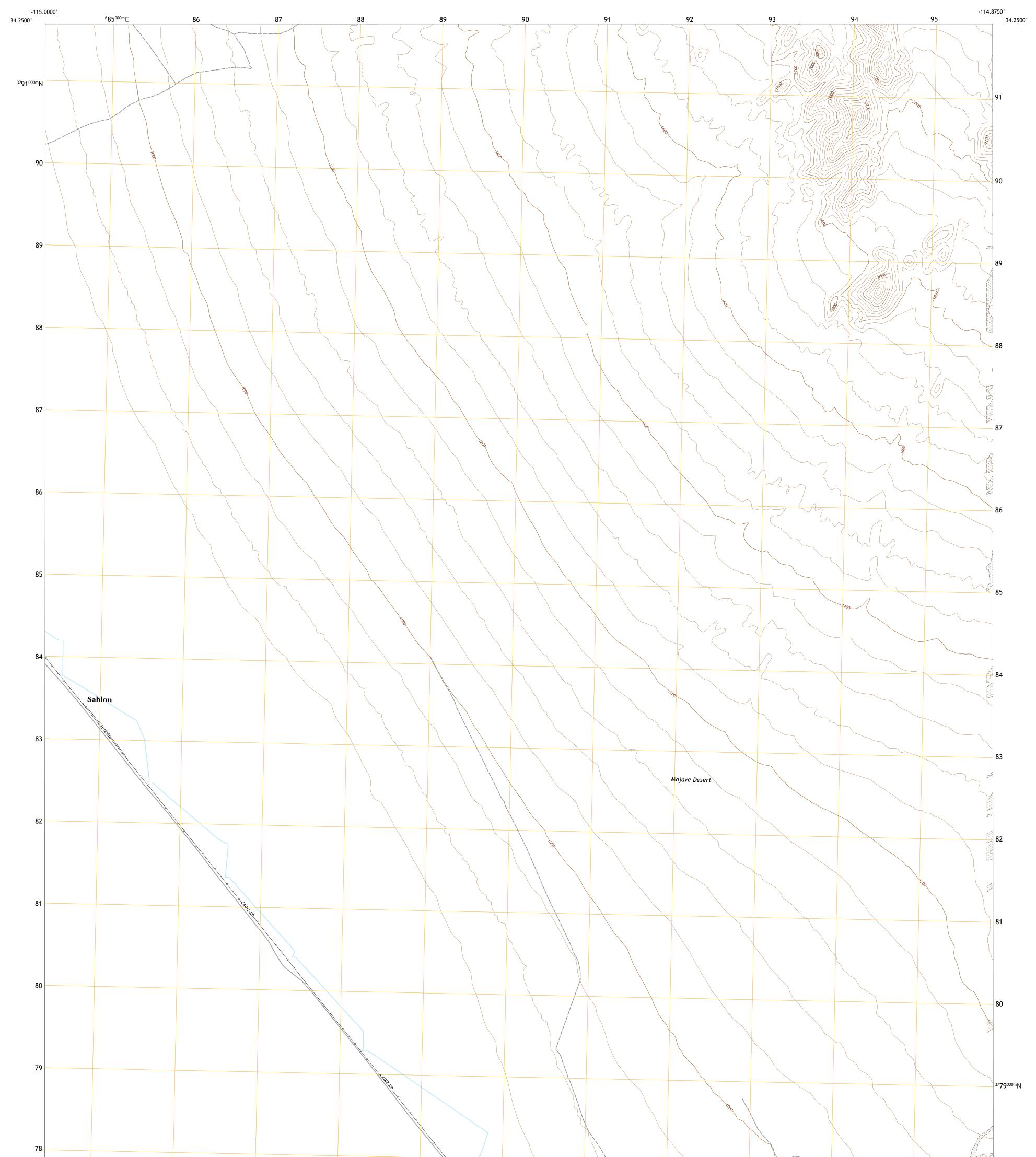



U.S. DEPARTMENT OF THE INTERIOR U.S. GEOLOGICAL SURVEY



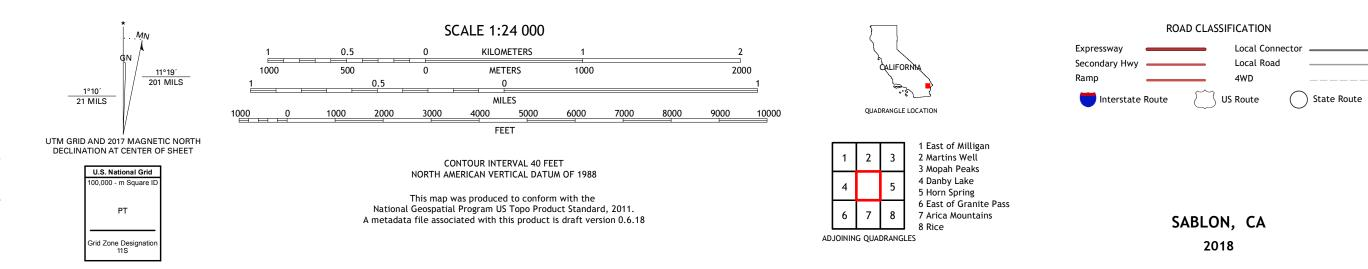
SABLON QUADRANGLE CALIFORNIA - SAN BERNARDINO COUNTY 7.5-MINUTE SERIES





Produced by the United States Geological Survey North American Datum of 1983 (NAD83) World Geodetic System of 1984 (WGS84). Projection and 1 000-meter grid:Universal Transverse Mercator, Zone 11S This map is not a legal document. Boundaries may be generalized for this map scale. Private lands within government reservations may not be shown. Obtain permission before entering private lands.

Imagery......NAIP, April 2016 - October 2016 Roads.......ORIS, 1981 - 2016 Names......GNIS, 1981 - 2016 Hydrography......GNIS, 1981 - 2016 Hydrography......National Hydrography Dataset, 2002 - 2018 Contours.....National Elevation Dataset, 2006 - 2009 Boundaries.....Multiple sources; see metadata file 2015 Public Land Survey System......BLM, 2018 Wetlands......BLM, 2018



NSN. 7 6 4 3 0 1 6 3 5 7 5 7 6 NGA REF NO. US GS X 2 4 K 3 9 1 0 7