
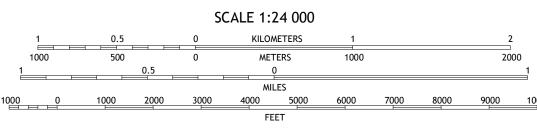


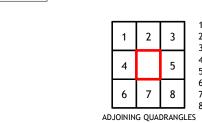
Produced by the United States Geological Survey





CONTOUR INTERVAL 10 FEET NORTH AMERICAN VERTICAL DATUM OF 1988

This map was produced to conform with the National Geospatial Program US Topo Product Standard, 2011. A metadata file associated with this product is draft version 0.6.18



1 Mecca 2 Mortmar 3 Orocopia Canyon 4 Oasis
5 Durmid
6 Seventeen Palms
7 Truckhaven
8 Durmid SE

QUADRANGLE LOCATION