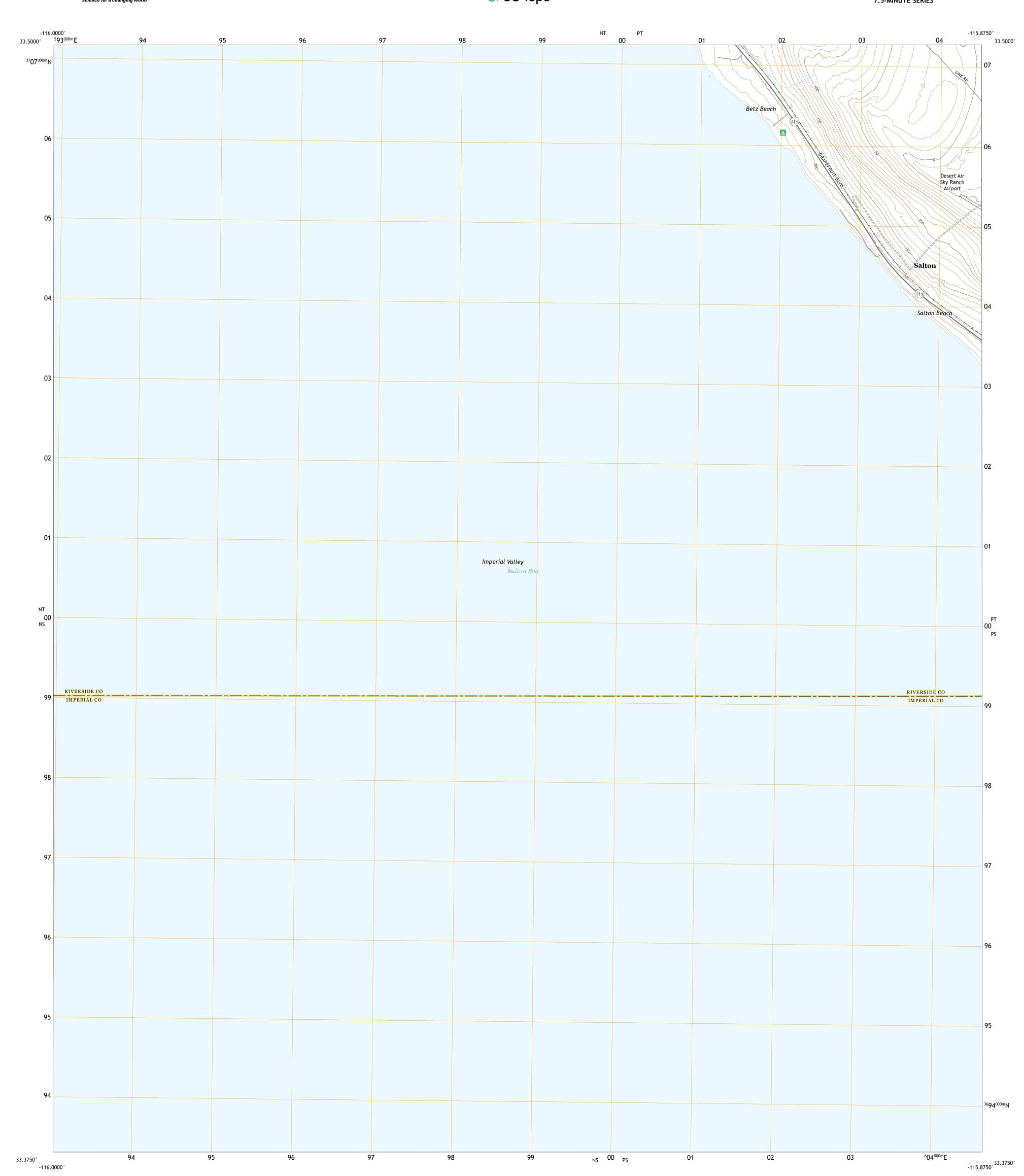

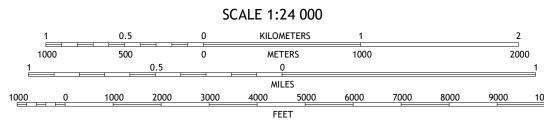
SALTON QUADRANGLE CALIFORNIA 7.5-MINUTE SERIES



Produced by the United States Geological Survey
North American Datum of 1983 (NAD83)
World Geodetic System of 1984 (WGS84). Projection and
1 000-meter grid:Universal Transverse Mercator, Zone 11S This map is not a legal document. Boundaries may be generalized for this map scale. Private lands within government reservations may not be shown. Obtain permission before entering private lands. 

-116.0000°





CONTOUR INTERVAL 10 FEET NORTH AMERICAN VERTICAL DATUM OF 1988

This map was produced to conform with the National Geospatial Program US Topo Product Standard.

QUADRANGLE LOCATION 1 Mecca 2 Mortmar 3 Orocopia Canyon 4 Oasis
5 Durmid
6 Seventeen Palms
7 Truckhaven
8 Durmid SE ADJOINING QUADRANGLES

