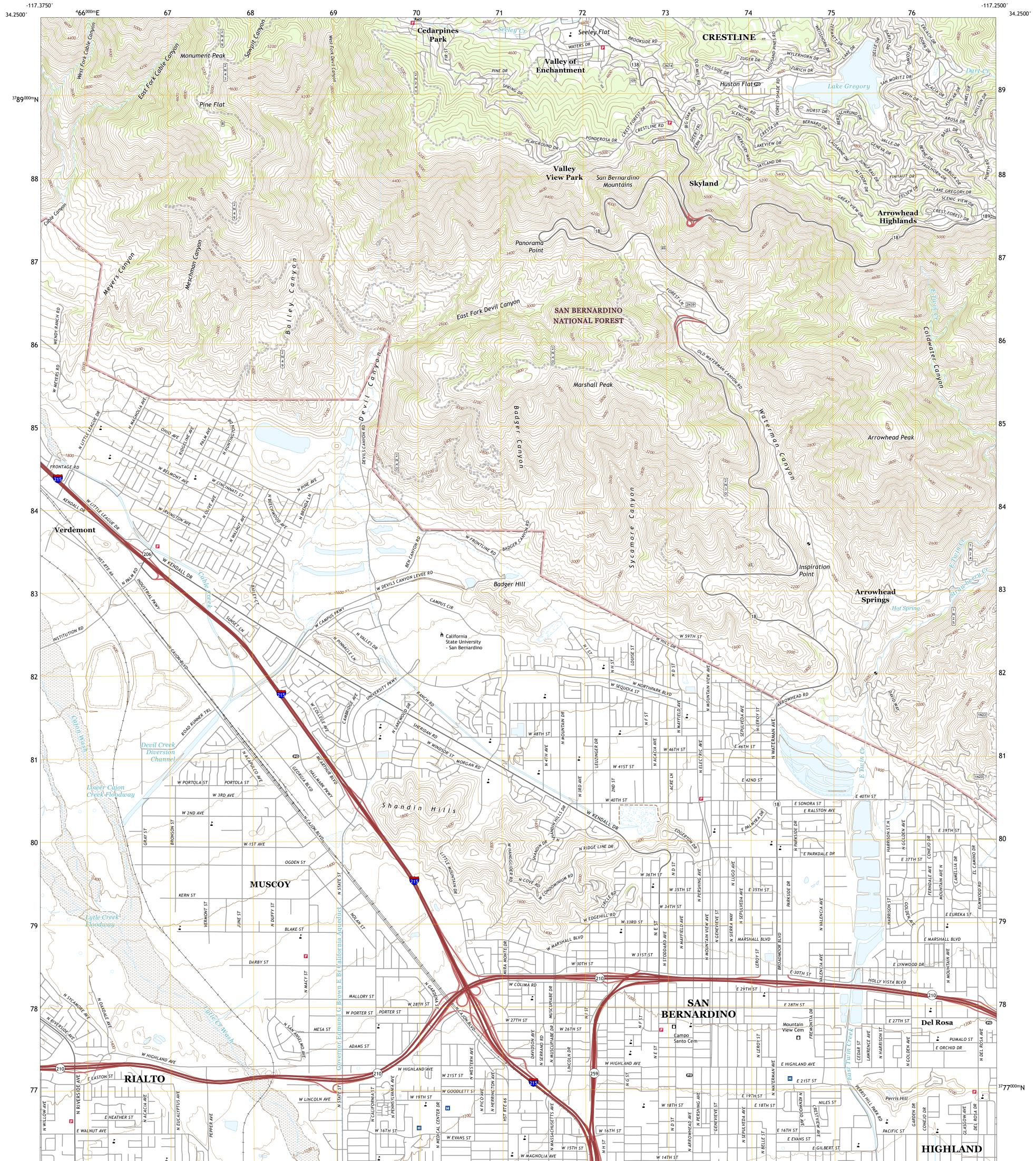





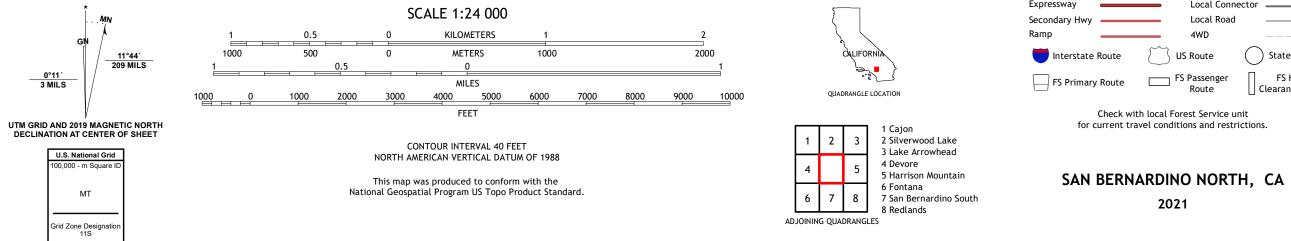
SAN BERNARDINO NORTH QUADRANGLE CALIFORNIA - SAN BERNARDINO COUNTY 7.5-MINUTE SERIES



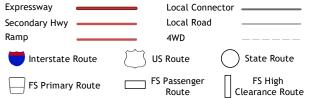


Produced by the United States Geological Survey North American Datum of 1983 (NAD83) World Geodetic System of 1984 (WGS84). Projection and 1 000-meter grid:Universal Transverse Mercator, Zone 11S This map is not a legal document. Boundaries may be generalized for this map scale. Private lands within government reservations may not be shown. Obtain permission before entering private lands.

Imagery......NAIP, April 2020 - April 2020 Roads.....U.S. Census Bureau, 2016 - 2018 Roads within US Forest Service Lands......FSTopo Data with limited Forest Service updates, 2018GNIS, 1981 - 2021 ...National Hydrography Dataset, 2001 - 2020 Names. Hydrography.....



ROAD CLASSIFICATION



Check with local Forest Service unit for current travel conditions and restrictions.

2021