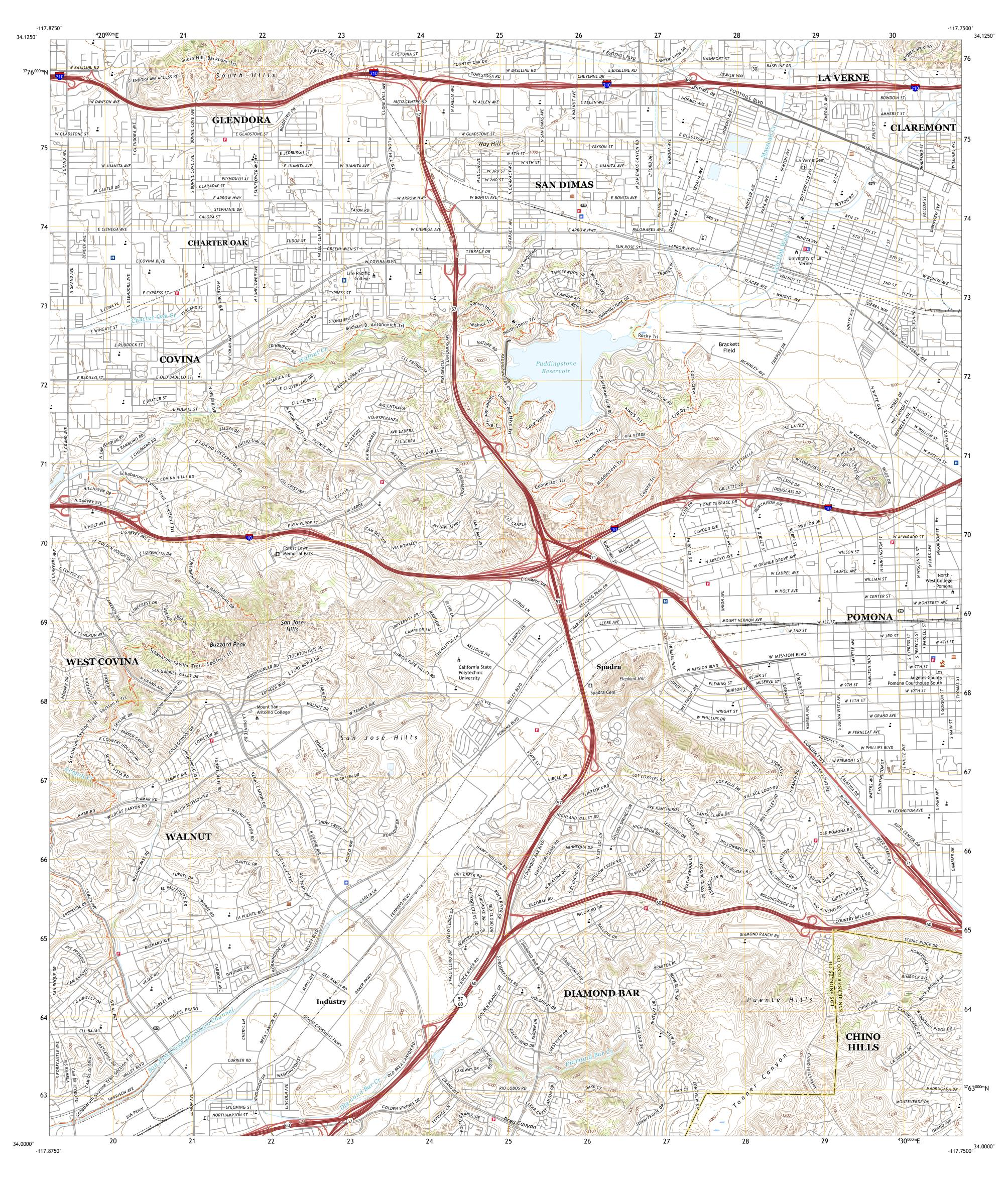
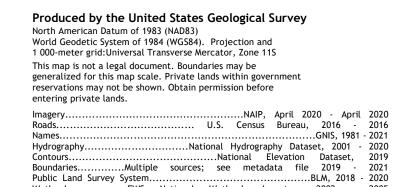

**U.S. GEOLOGICAL SURVEY** 

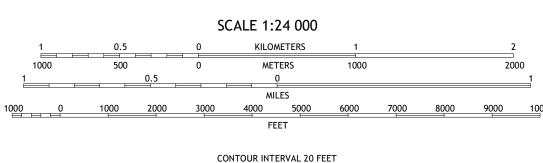




Wetlands.....FWS National Wetlands Inventory 2002 - 2005



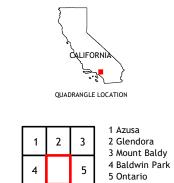
Grid Zone Designati 11S



NORTH AMERICAN VERTICAL DATUM OF 1988

This map was produced to conform with the

National Geospatial Program US Topo Product Standard.



ADJOINING QUADRANGLES

6 La Habra

7 Yorba Linda

8 Prado Dam

