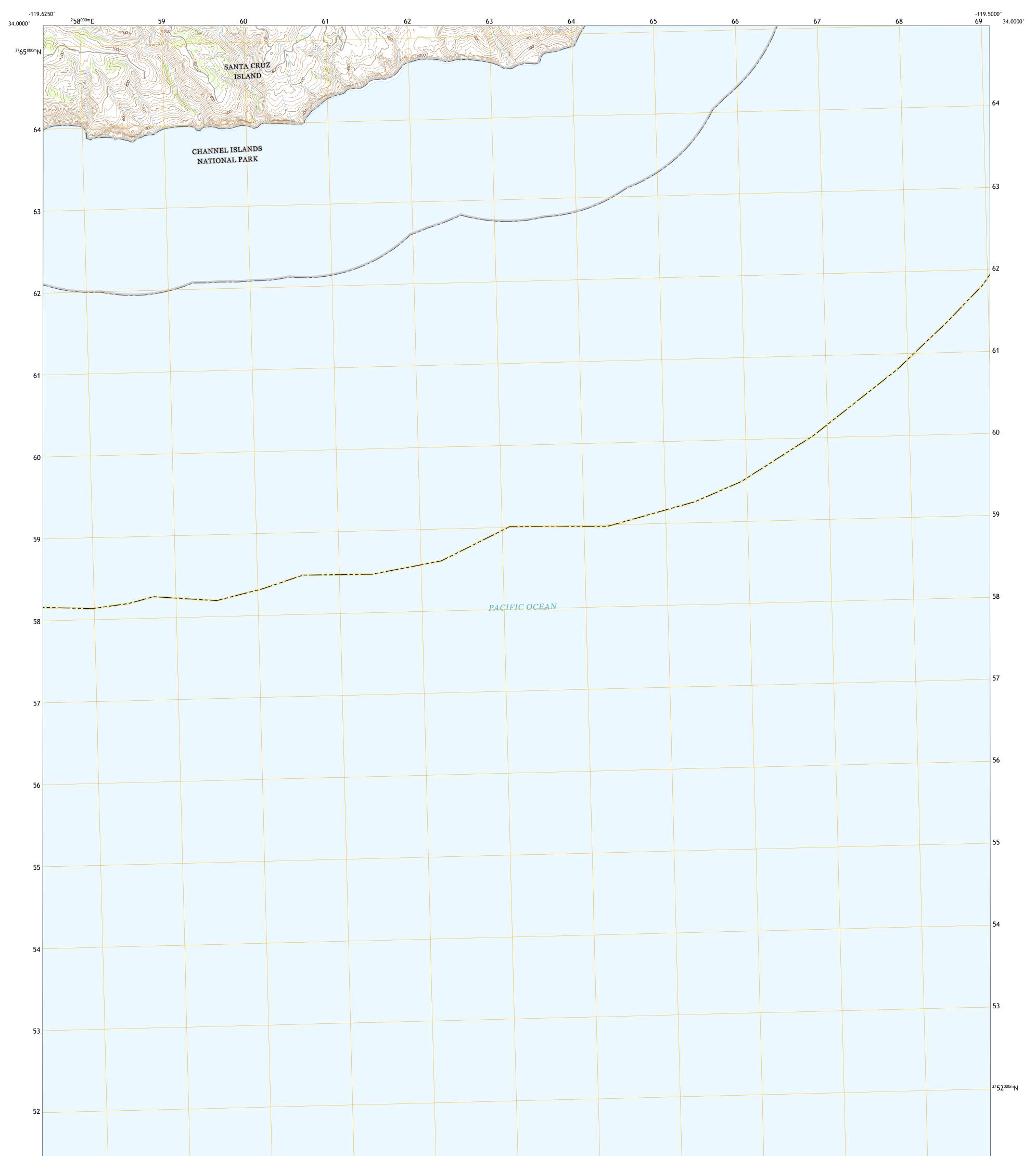



U.S. DEPARTMENT OF THE INTERIOR U.S. GEOLOGICAL SURVEY



SANTA CRUZ ISLAND D OE S QUADRANGLE CALIFORNIA - SANTA BARBARA COUNTY 7.5-MINUTE SERIES





Produced by the United States Geological Survey North American Datum of 1983 (NAD83) World Geodetic System of 1984 (WGS84). Projection and 1 000-meter grid:Universal Transverse Mercator, Zone 11S This map is not a legal document. Boundaries may be generalized for this map scale. Private lands within government reservations may not be shown. Obtain permission before entering private lands.

 Imagery.......NAIP, June 2016 - October 2016

 Roads......U.S. Census Bureau, 2017 - 2018

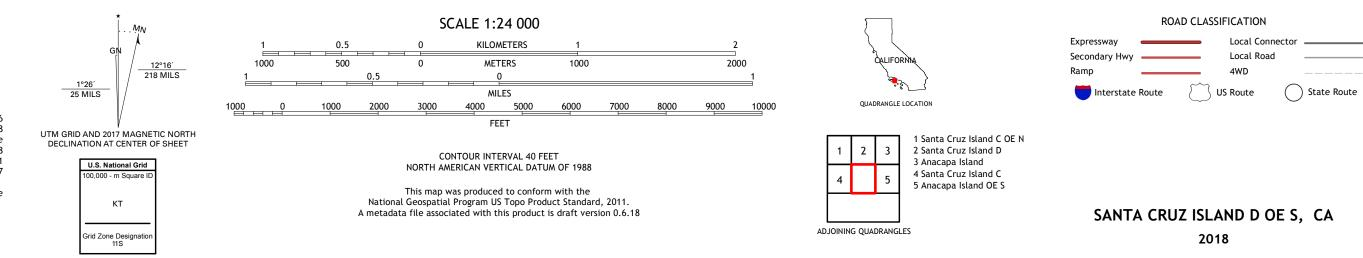
 Names.......GNIS, Not Available

 Hydrography.....National Hydrography Dataset, 2004 - 2018

 Contours.....National Elevation Dataset, 2011

 Boundaries......Multiple sources; see metadata file 2016 - 2017

 Wetlands......FWS National Wetlands Inventory Not Available



NSN. 7 6 4 3 0 1 6 3 5 7 6 9 0 NGA REF NO. US GSX 2 4 K 7 6 1 8 6