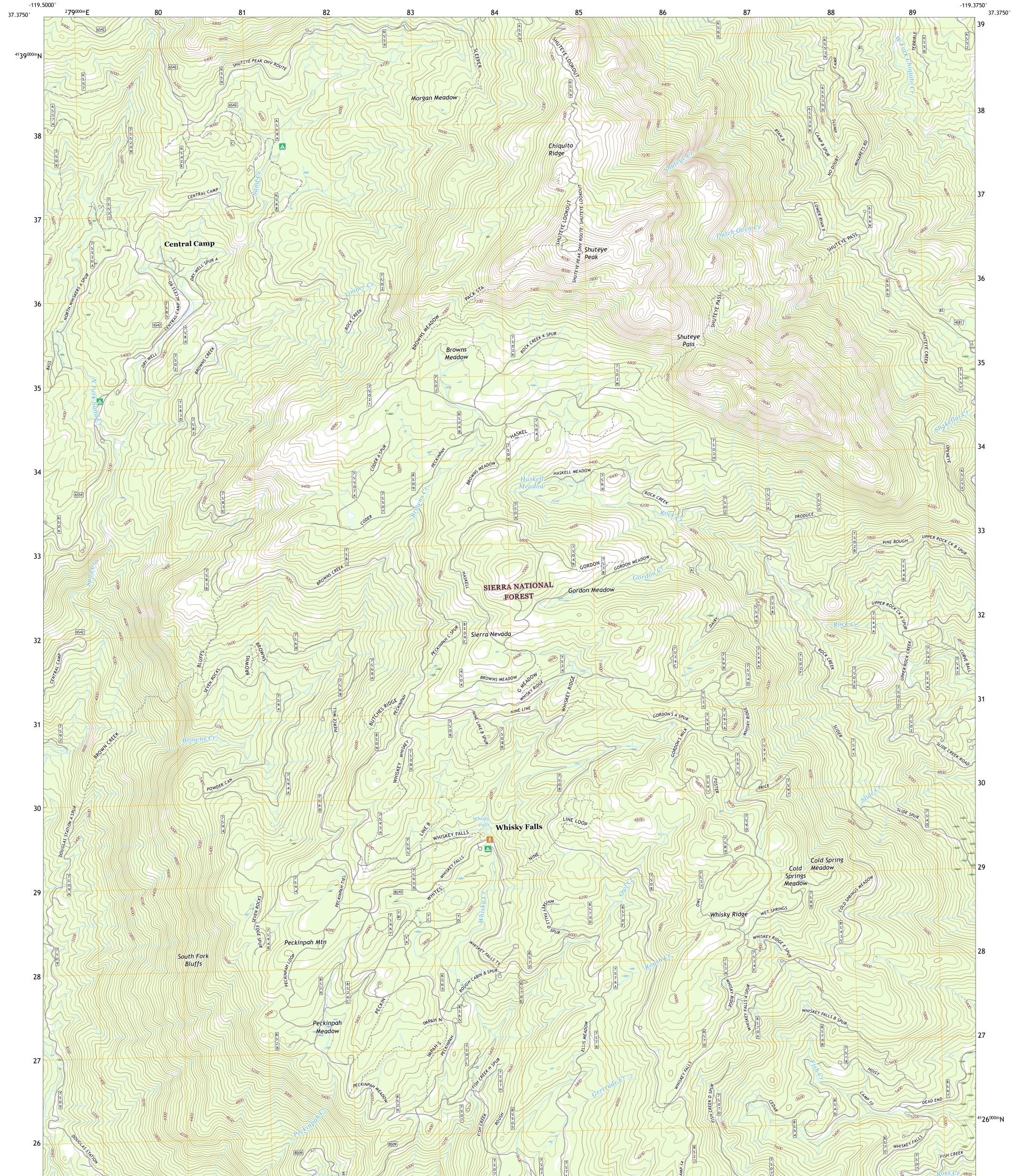


U.S. DEPARTMENT OF THE INTERIOR U.S. GEOLOGICAL SURVEY



DUEST STRIKE

SHUTEYE PEAK QUADRANGLE CALIFORNIA - MADERA COUNTY 7.5-MINUTE SERIES





 Produced by the United States Geological Survey

 North American Datum of 1983 (NAD83)

 World Geodetic System of 1984 (WGS84). Projection and

 1 000-meter grid:Universal Transverse Mercator, Zone 11S

 This map is not a legal document. Boundaries may be

 generalized for this map scale. Private lands within government

 reservations may not be shown. Obtain permission before

 entering private lands.

 Imagery.

 Names.

 Names.

 Mational Hydrography.

 National Hydrography Dataset, 2001

 Boundaries.


 Multiple sources; see metadata file 2016 - 2017

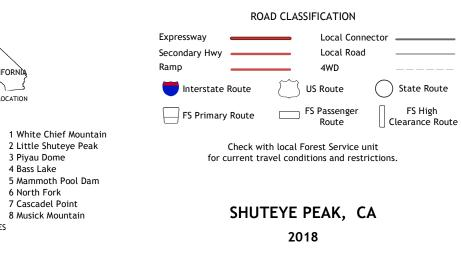
 Public Land Survey System

 Wetlands.

 Wetlands.

 Wetlands.





NSN. 7 6 4 3 0 1 6 3 5 7 7 8 7 NGA REF NO. US GSX24 K 4 1 2 3 4