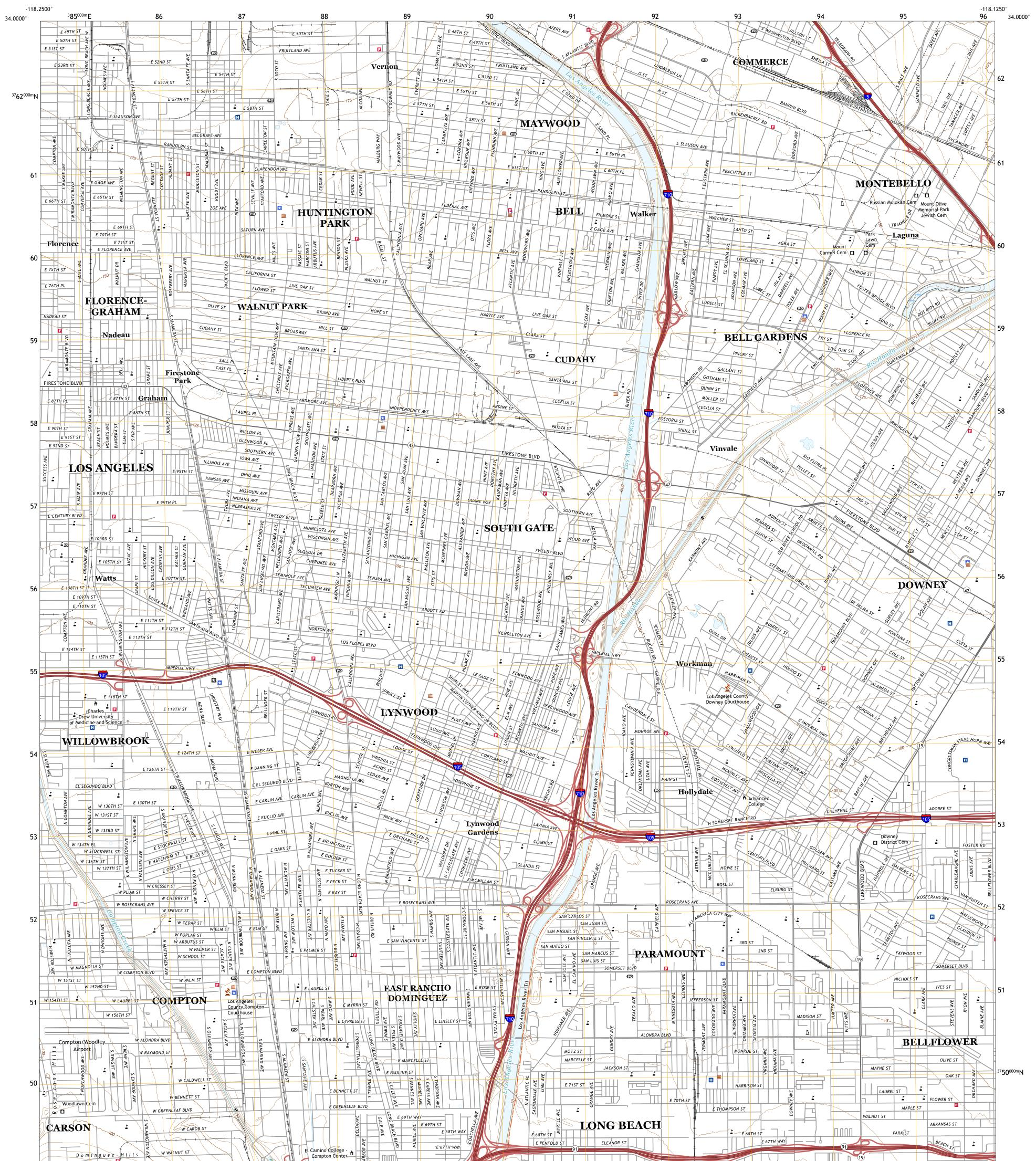
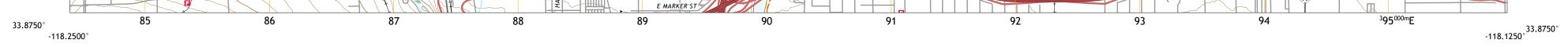


## U.S. DEPARTMENT OF THE INTERIOR **U.S. GEOLOGICAL SURVEY**



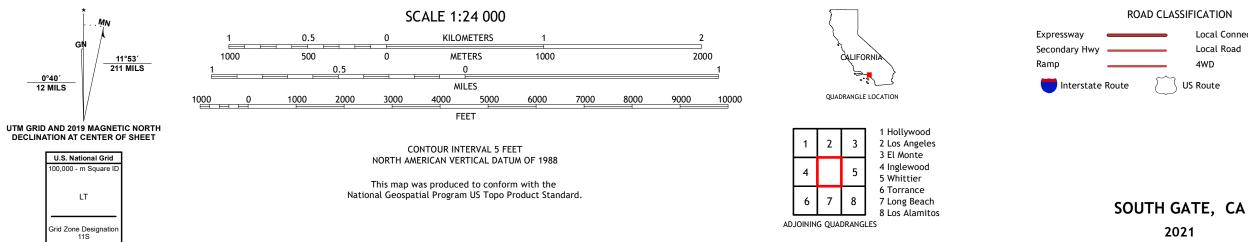
## SOUTH GATE QUADRANGLE **CALIFORNIA - LOS ANGELES COUNTY** 7.5-MINUTE SERIES





Produced by the United States Geological Survey North American Datum of 1983 (NAD83) World Geodetic System of 1984 (WGS84). Projection and 1 000-meter grid:Universal Transverse Mercator, Zone 11S This map is not a legal document. Boundaries may be generalized for this map scale. Private lands within government reservations may not be shown. Obtain permission before entering private lands.

...NAIP, May 2020 - May 2020 Imagery... U.S. Census Bureau, 2016 ......GNIS, 1981 - 2021 Roads. Names.... Hydrography..... ..National Hydrography Dataset, 2001 - 2020 .....National Elevation Dataset, 2018 .....Nultiple sources; see metadata file 2019 - 2021 Contours.. Boundaries.... Public Land Survey System..... ...BLM, 2020 Wetlands......FWS National Wetlands Inventory 2002 - 2005





2021

