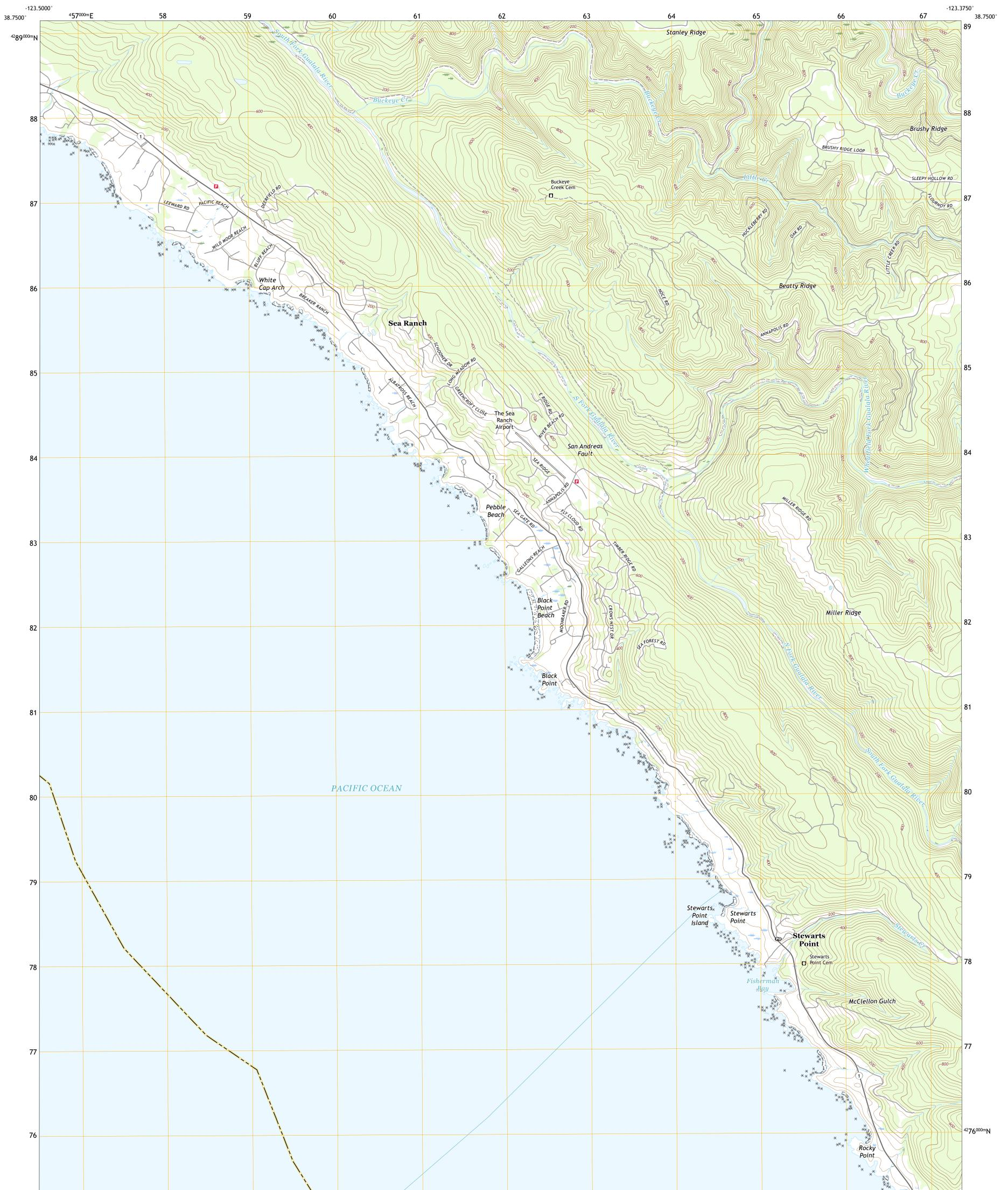



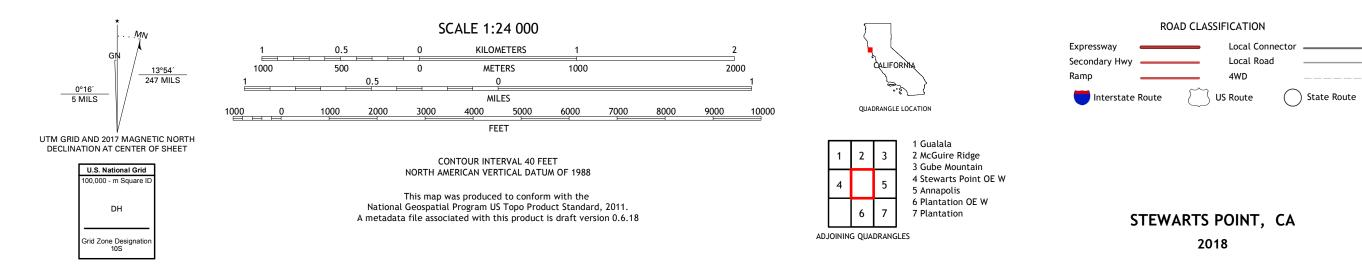


STEWARTS POINT QUADRANGLE CALIFORNIA - SONOMA COUNTY 7.5-MINUTE SERIES





Produced by the United States Geological Survey North American Datum of 1983 (NAD83) World Geodetic System of 1984 (WGS84). Projection and 1 000-meter grid:Universal Transverse Mercator, Zone 10S This map is not a legal document. Boundaries may be generalized for this map scale. Private lands within government reservations may not be shown. Obtain permission before entering private lands.



## NSN. 7 6 4 3 0 1 6 3 5 7 8 8 5 NGA REF NO. US GSX 2 4 K 4 3 1 8 6