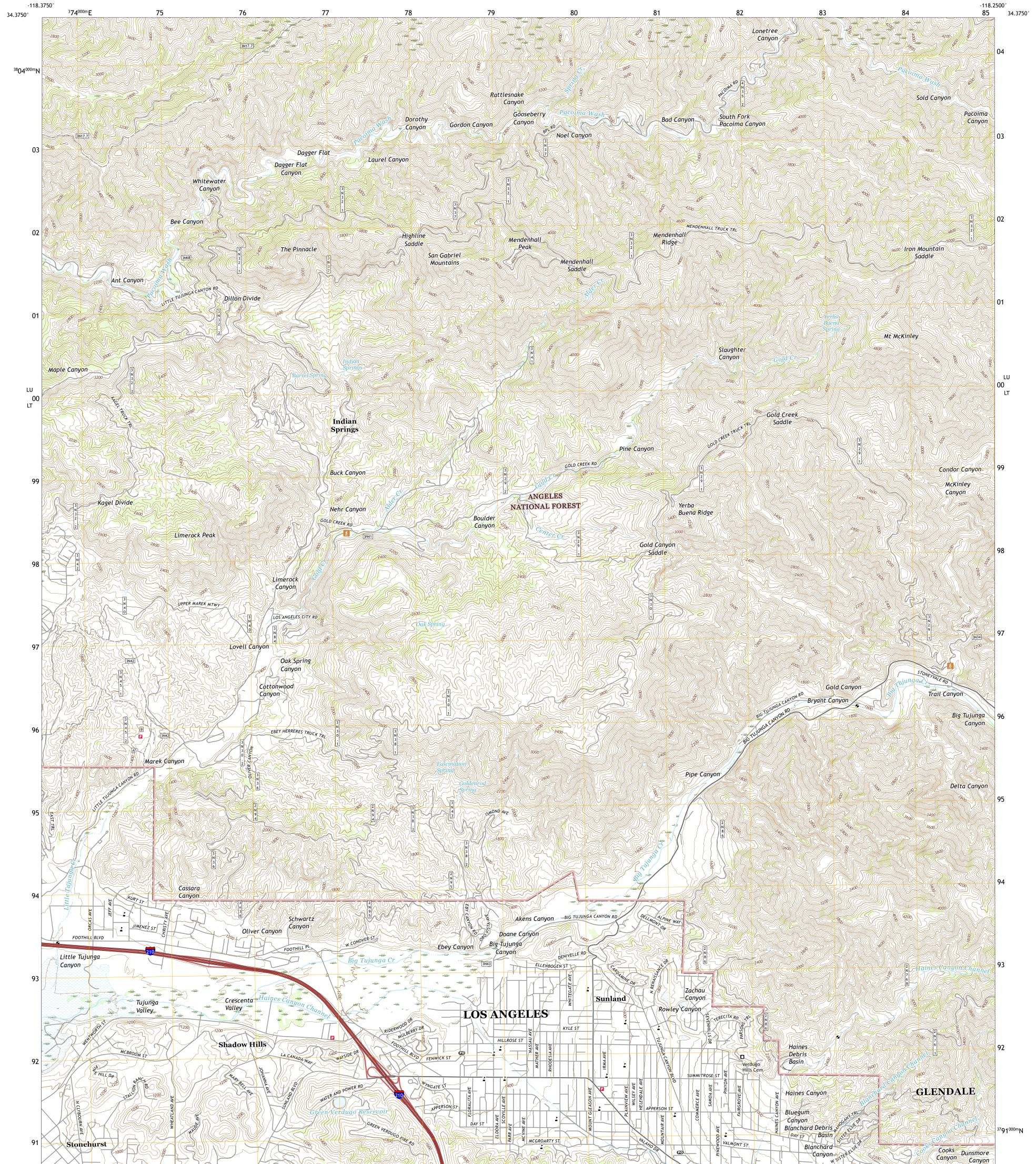


## U.S. DEPARTMENT OF THE INTERIOR U.S. GEOLOGICAL SURVEY



UIS

SUNLAND QUADRANGLE CALIFORNIA - LOS ANGELES COUNTY 7.5-MINUTE SERIES





Produced by the United States Geological Survey North American Datum of 1983 (NAD83) World Geodetic System of 1984 (WGS84). Projection and 1 000-meter grid: Universal Transverse Mercator, Zone 11S This map is not a legal document. Boundaries may be generalized for this map scale. Private lands within government reservations may not be shown. Obtain permission before entering private lands.


.....NAIP, May 2016 - October 2016 Imagery... 

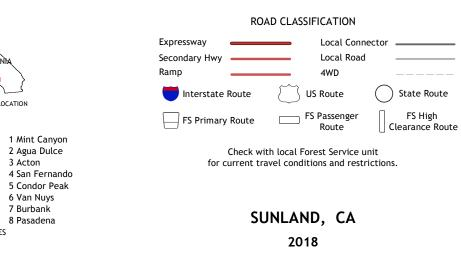
 Hydrography
 National
 Hydrography
 Dataset, 2001

 Contours
 National
 Elevation
 Dataset, 2018

 Boundaries
 Multiple
 sources; see
 metadata
 file
 2015

 Public
 Land
 Survey
 System
 BLM, 2018
 2016





....

3 Acton

7 Burbank

3

5

## NSN. 7 6 4 3 0 1 6 3 5 7 9 1 2 NGA REF NO. US GS X 2 4 K 4 3 8 2 1