



USEST SEPARCE USEST SEPARCE

TAYLOR CANYON QUADRANGLE CALIFORNIA 7.5-MINUTE SERIES

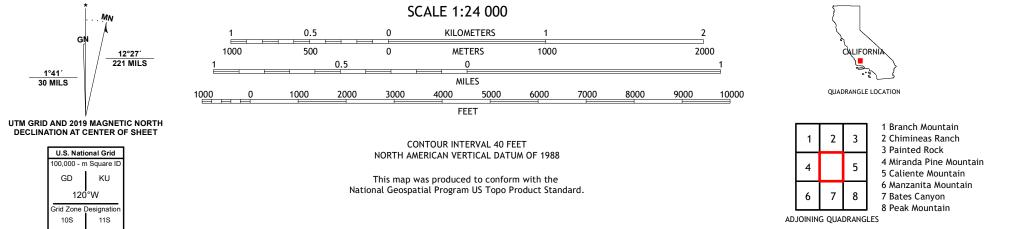




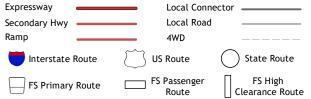
Produced by the United States Geological Survey North American Datum of 1983 (NAD83) World Geodetic System of 1984 (WGS84). Projection and 1 000-meter grid:Universal Transverse Mercator, Zone 11S This map is not a legal document. Boundaries may be generalized for this map scale. Private lands within government reservations may not be shown. Obtain permission before entering private lands.

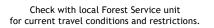
Imagery.....NAIP, May 2020 - May 2020 Roads.....U.S. Census Bureau, 2016 - 2018 Roads within US Forest Service Lands......FSTopo Data  1°41′ 30 MILS

120<sup>°</sup>W



ROAD CLASSIFICATION





TAYLOR CANYON, CA

2021