

FG

Grid Zone Designation 10S

Produced by the United States Geological Survey

generalized for this map scale. Private lands within government reservations may not be shown. Obtain permission before

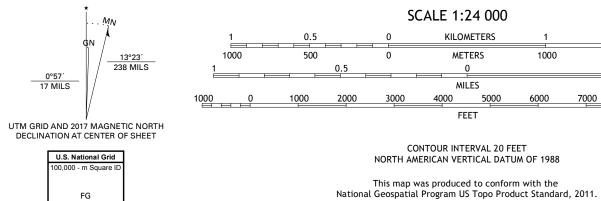
North American Datum of 1983 (NAD83) World Geodetic System of 1984 (WGS84). Projection and 1 000-meter grid:Universal Transverse Mercator, Zone 10S

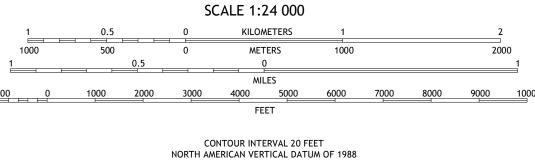
This map is not a legal document. Boundaries may be

entering private lands.

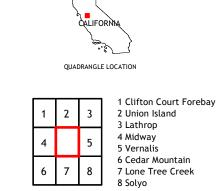
Imagery.... Roads.....

Names....





A metadata file associated with this product is draft version 0.6.18



ADJOINING QUADRANGLES



TRACY, CA

2018