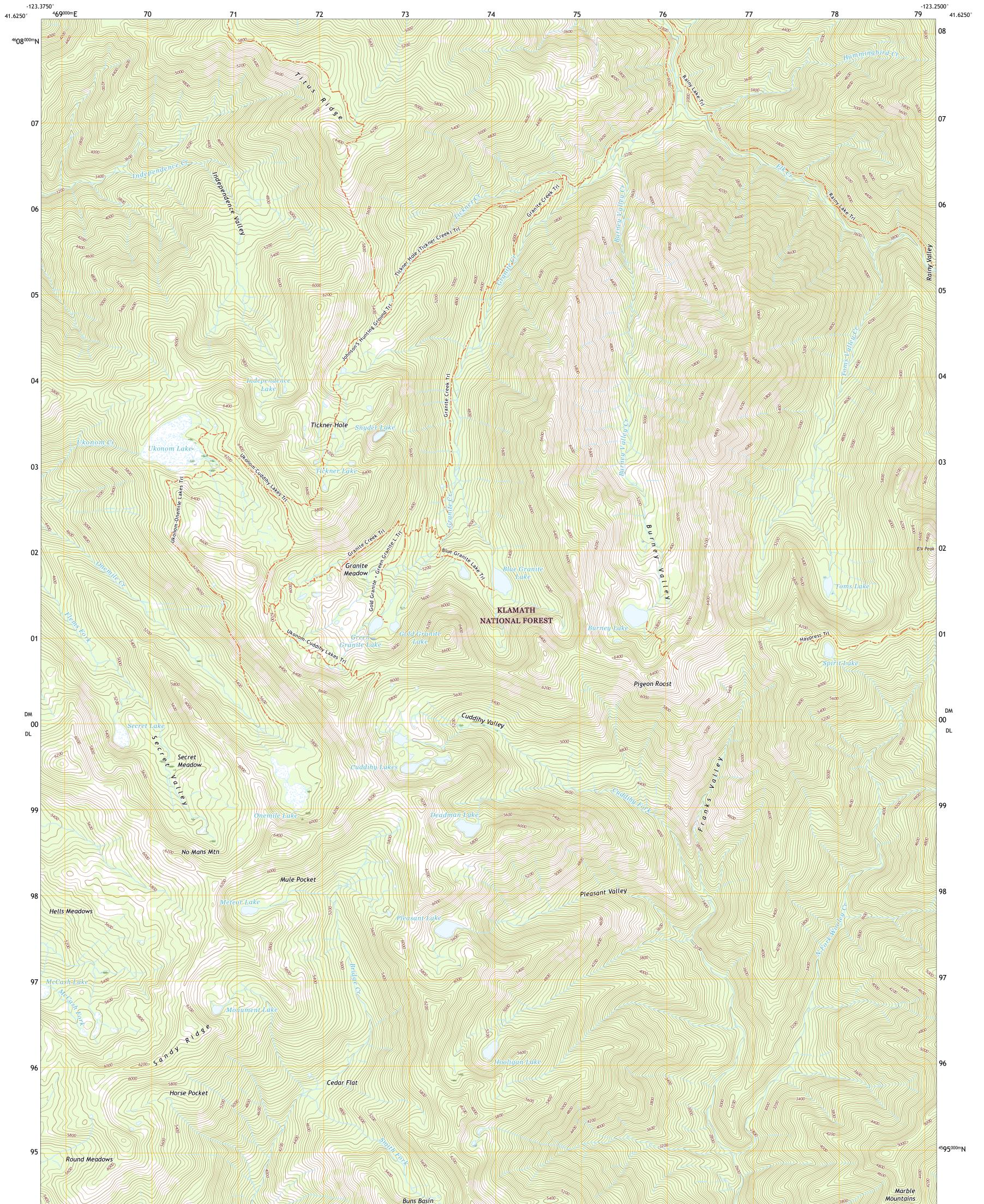


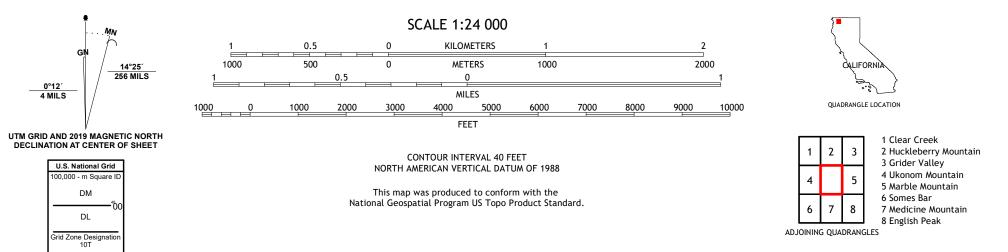
TOREST STATE

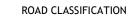
UKONOM LAKE QUADRANGLE CALIFORNIA - SISKIYOU COUNTY 7.5-MINUTE SERIES

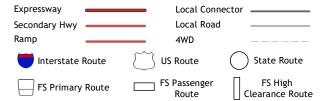


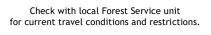


Produced by the United States Geological Survey North American Datum of 1983 (NAD83) World Geodetic System of 1984 (WGS84). Projection and 1 000-meter grid:Universal Transverse Mercator, Zone 10T This map is not a legal document. Boundaries may be generalized for this map scale. Private lands within government reservations may not be shown. Obtain permission before entering private lands.









UKONOM LAKE, CA

## 2022

## NSN. 7 6 4 3 0 1 6 3 5 8 0 7 1 NGA REF NO.U S G S X 2 4 K 4 6 2 6 1