Produced by the United States Geological Survey

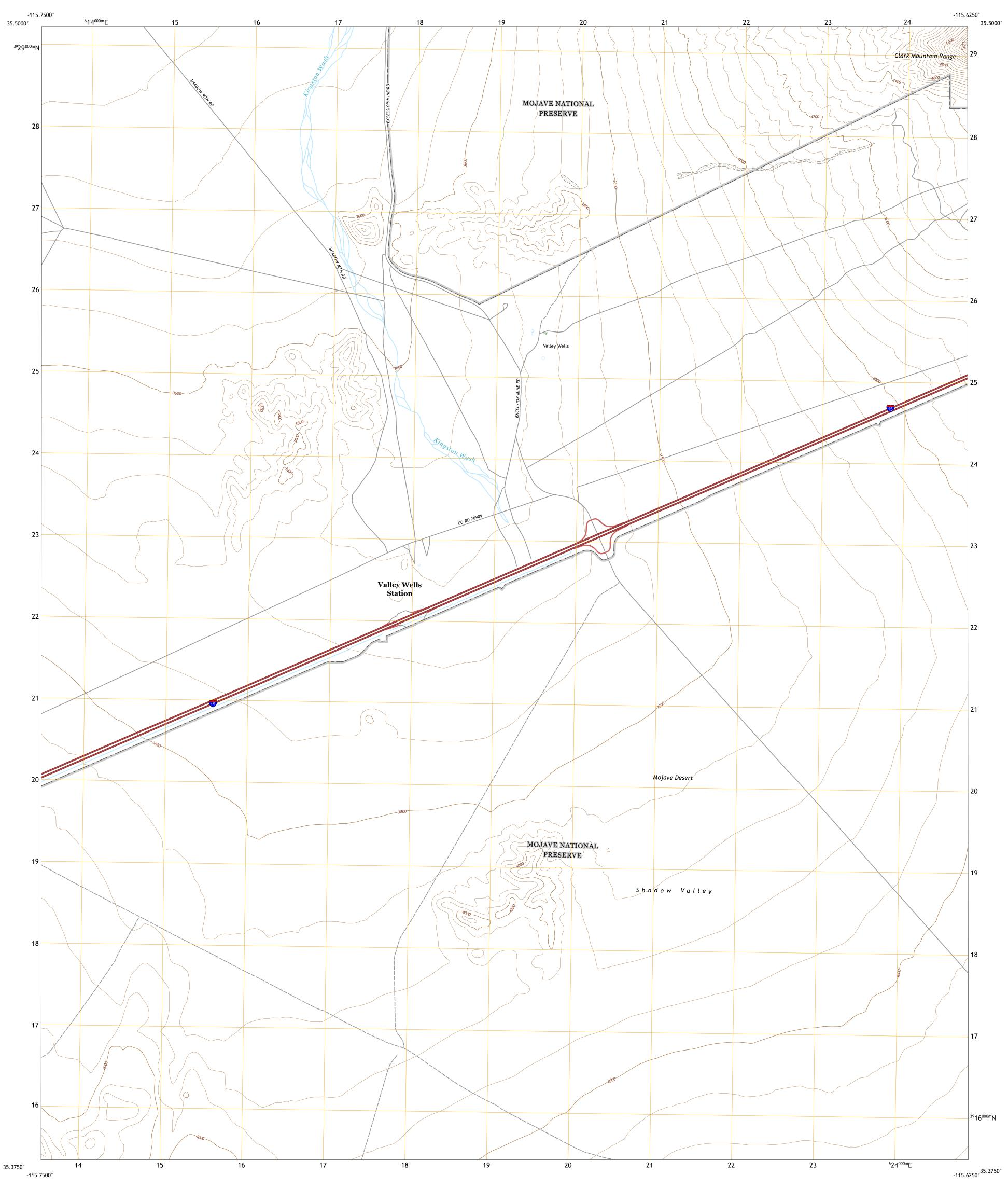
This map is not a legal document. Boundaries may be generalized for this map scale. Private lands within government reservations may not be shown. Obtain permission before


Grid Zone Designation


North American Datum of 1983 (NAD83) World Geodetic System of 1984 (WGS84). Projection and 1 000-meter grid:Universal Transverse Mercator, Zone 11S

entering private lands.

Imagery.... Roads..... Names.....







ROAD CLASSIFICATION

US Route

VALLEY WELLS, CA

2018

8 Cima Dome

ADJOINING QUADRANGLES

Local Connector _____

State Route

Local Road

4WD