
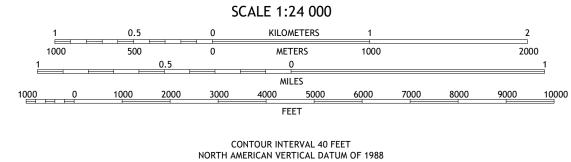


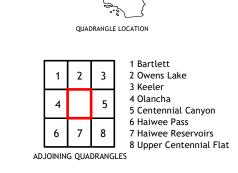
Produced by the United States Geological Survey



Grid Zone Designation



This map was produced to conform with the National Geospatial Program US Topo Product Standard.



Secondary Hwy

Interstate Route