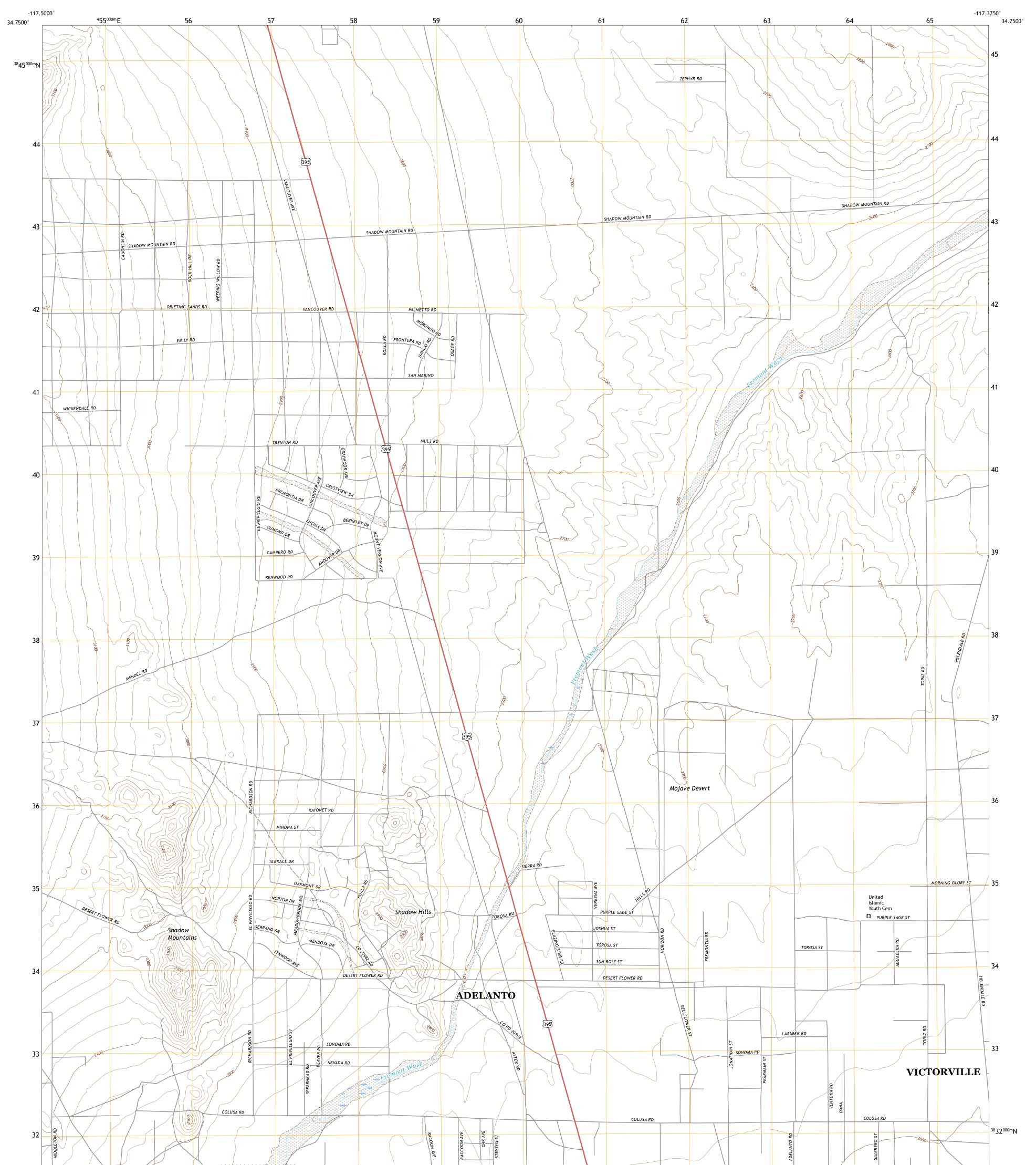



U.S. DEPARTMENT OF THE INTERIOR U.S. GEOLOGICAL SURVEY



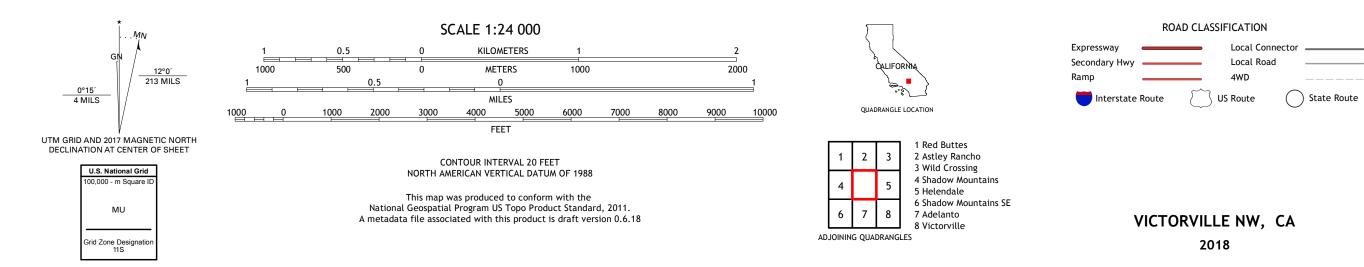
VICTORVILLE NW QUADRANGLE CALIFORNIA - SAN BERNARDINO COUNTY 7.5-MINUTE SERIES





Produced by the United States Geological Survey North American Datum of 1983 (NAD83) World Geodetic System of 1984 (WGS84). Projection and 1 000-meter grid:Universal Transverse Mercator, Zone 11S This map is not a legal document. Boundaries may be generalized for this map scale. Private lands within government reservations may not be shown. Obtain permission before entering private lands.

Imagery......NAIP, May 2016 - October 2016Roads......U.S.CensusBureau, 2016Names......GNIS, 1990 - 2018Hydrography.....National Hydrography Dataset, 2001 - 2018Contours.....National Elevation Dataset, 2006 - 2018Boundaries.....Multiple sources; see metadata file 2016 - 2017Public Land Survey System......BLM, 2018Wetlands.....FWSNational WetlandsInventory2012



NSN. 7 6 4 3 0 1 6 3 5 8 1 0 2 NGA REF NO. US GS X 2 4 K 4 6 8 9 2