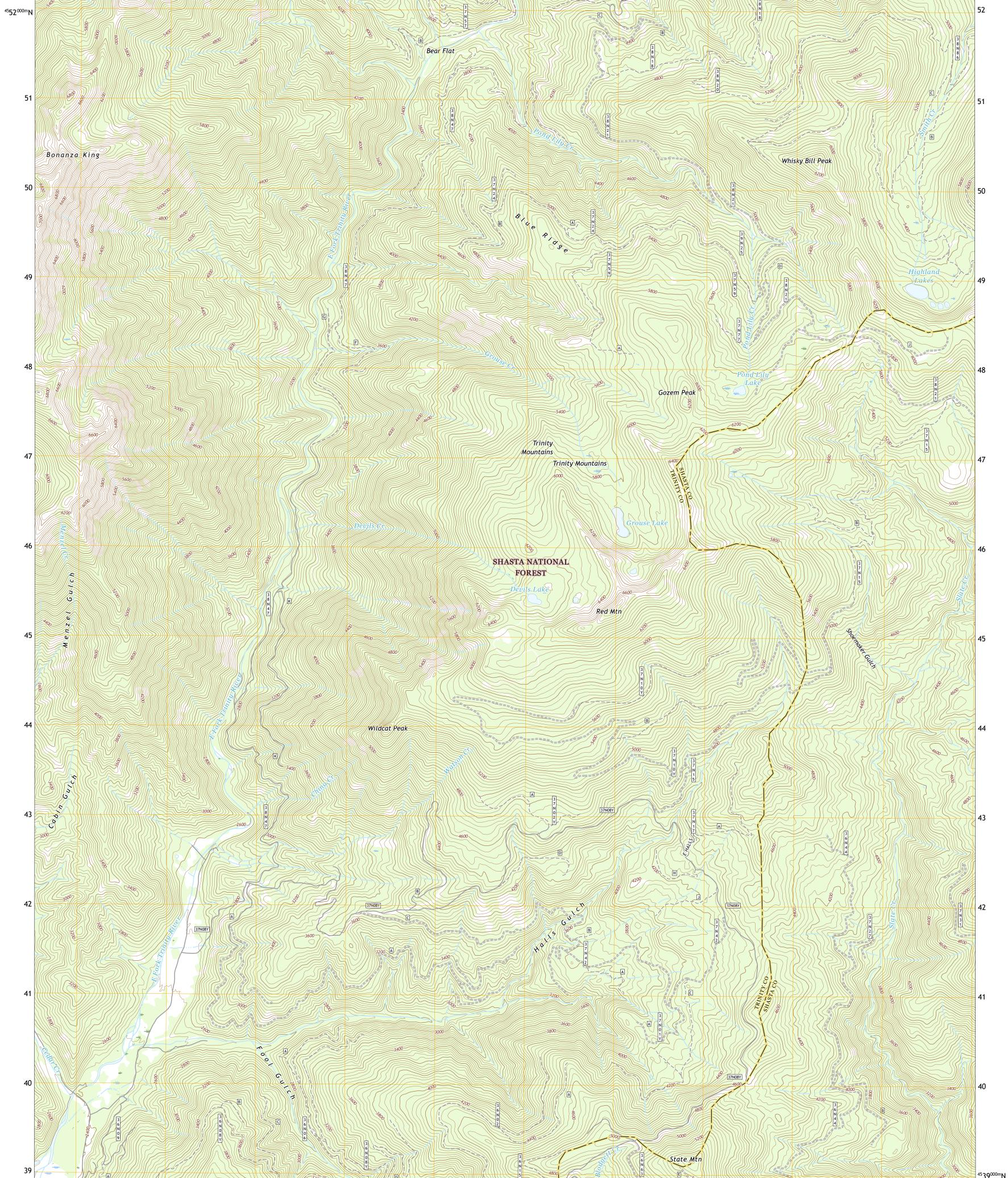



WHISKY BILL PEAK QUADRANGLE CALIFORNIA

7.5-MINUTE SERIES





Produced by the United States Geological Survey North American Datum of 1983 (NAD83) World Geodetic System of 1984 (WGS84). Projection and 1 000-meter grid:Universal Transverse Mercator, Zone 10T This map is not a legal document. Boundaries may be generalized for this map scale. Private lands within government reservations may not be shown. Obtain permission before entering private lands.

-122.6250°

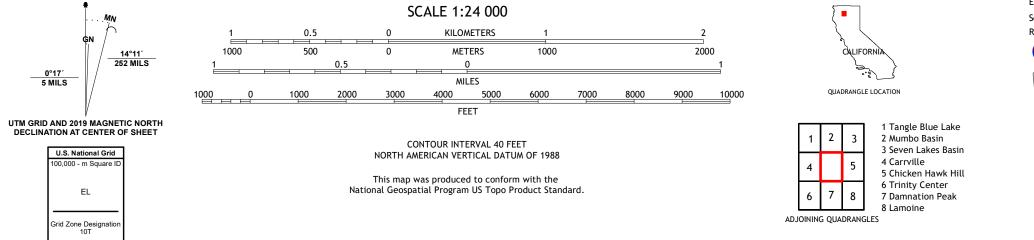
41.1250°

⁵32^{000m}E

33

34

Imagery......NAIP, July 2020 - July 2020 Roads.....U.S. Census Bureau, 2016 - 2018 Roads within US Forest Service Lands......FSTopo Data with limited Forest Service updates, 2017 Names......GNIS, 1981 - 2021 Hydrography.....National Hydrography Dataset, 2003 - 2019 Contours.....Multiple sources; see metadata file 2017 - 2021 Public Land Survey System......BLM, 2020 Wetlands.....BLM, 2020



ROAD CLASSIFICATION

Expressway Local Connector Secondary Hwy Local Road Ramp 4WD US Route State Route 🛑 Interstate Route FS Passenger FS High Clearance Route FS Primary Route Route

Check with local Forest Service unit for current travel conditions and restrictions.

WHISKY BILL PEAK, CA

2021