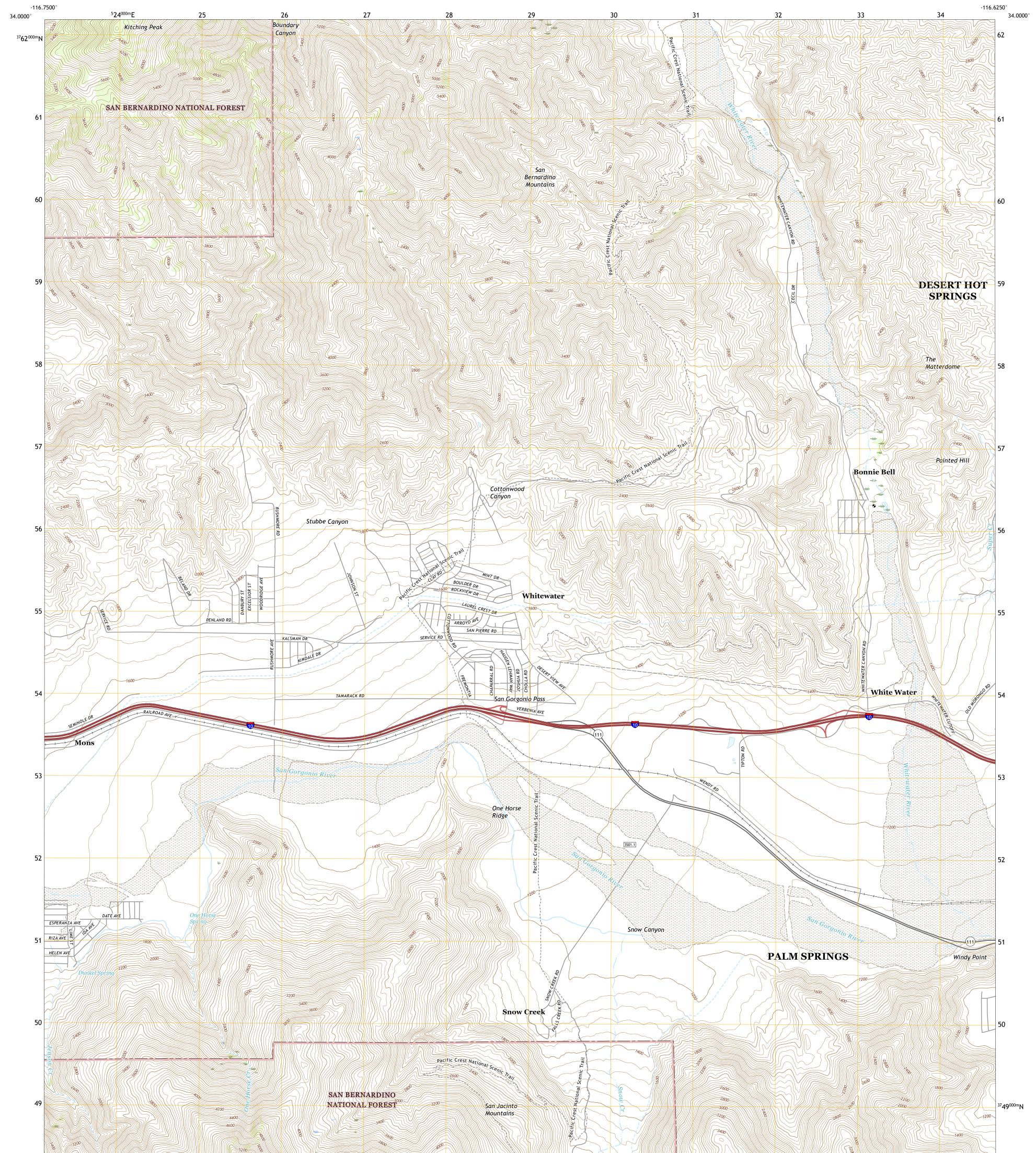


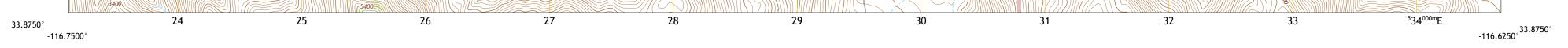
U.S. DEPARTMENT OF THE INTERIOR U.S. GEOLOGICAL SURVEY



USSEST SEPARCE USSEST

WHITE WATER QUADRANGLE CALIFORNIA - RIVERSIDE COUNTY 7.5-MINUTE SERIES





Produced by the United States Geological Survey North American Datum of 1983 (NAD83) World Geodetic System of 1984 (WGS84). Projection and 1 000-meter grid:Universal Transverse Mercator, Zone 11S This map is not a legal document. Boundaries may be generalized for this map scale. Private lands within government reservations may not be shown. Obtain permission before entering private lands.NAIP, May 2016 - October 2016 Imagery... Roads.....

 Imagery.
 NAIP, May 2016 - October 2016

 Roads.
 U.S. Census Bureau, 2016

 Roads within US Forest Service Lands.
 FSTopo Data

 with limited Forest Service updates, 2018

 Names.
 GNIS, 1981 - 2018


 Hydrography.
 National Hydrography Dataset, 2002

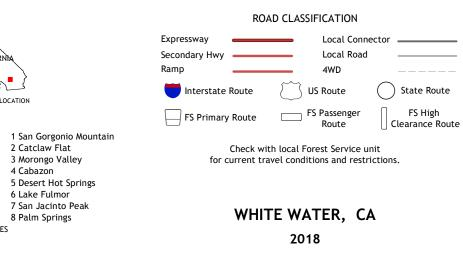
 Contours.
 Multiple sources; see metadata file 2015

 Public Land Survey System.
 BLM, 2018

 Wetlands.
 FWS National Wetlands Inventory 1985 - 2014

0°10′ 3 MILS





NSN. 764301635824K48788