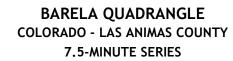
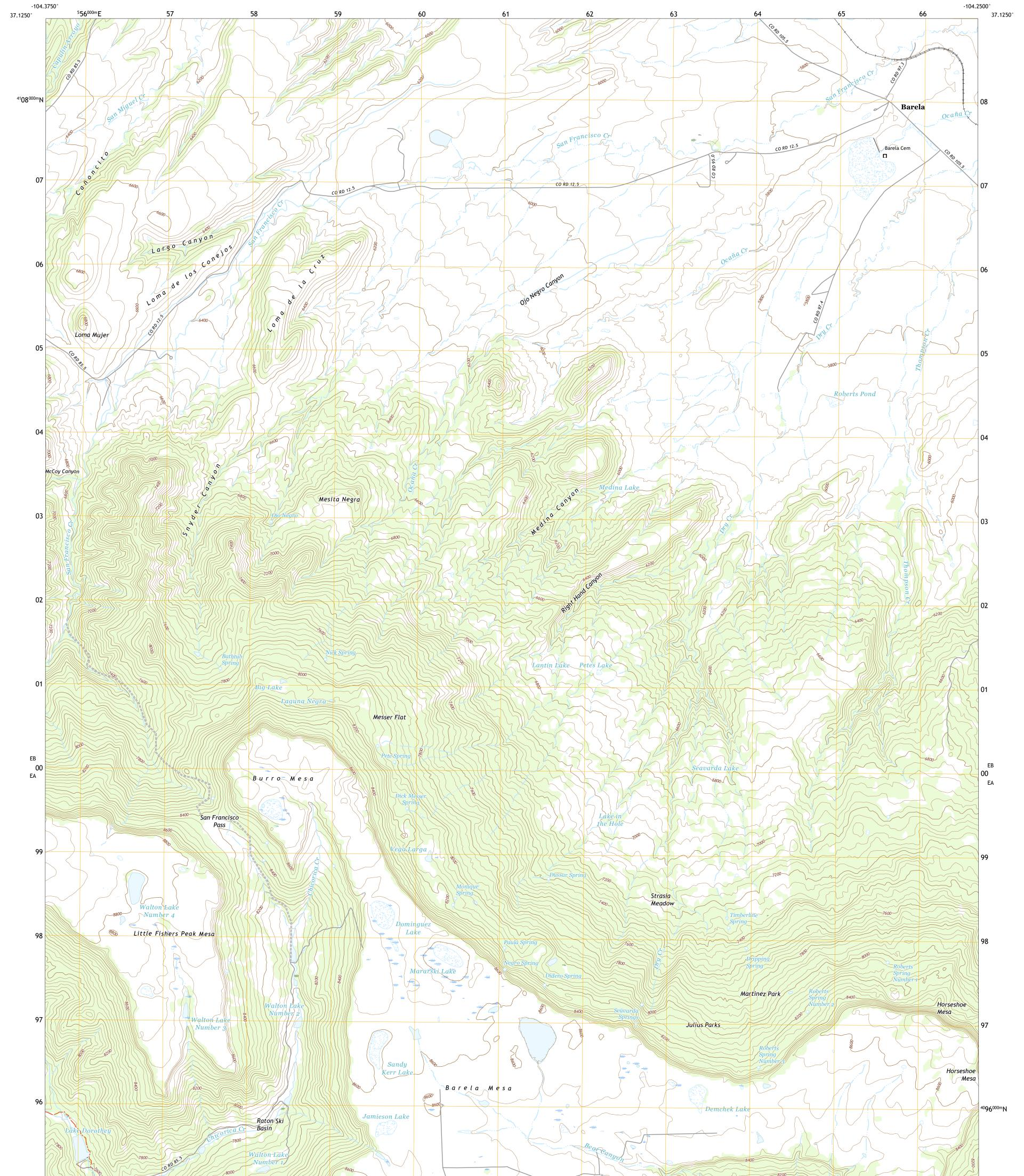


## U.S. DEPARTMENT OF THE INTERIOR U.S. GEOLOGICAL SURVEY



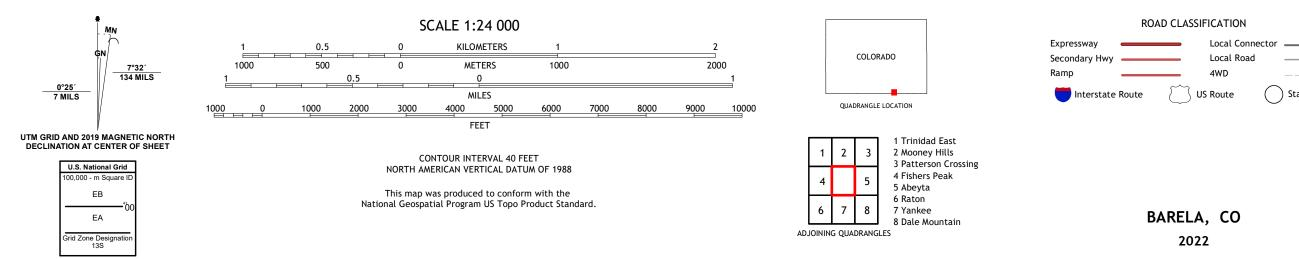






Produced by the United States Geological Survey North American Datum of 1983 (NAD83) World Geodetic System of 1984 (WGS84). Projection and 1 000-meter grid:Universal Transverse Mercator, Zone 13S This map is not a legal document. Boundaries may be generalized for this map scale. Private lands within government reservations may not be shown. Obtain permission before entering private lands.

Imagery......NAIP, September 2017 - November 2017Roads......U.S.CensusBureau,2016Names.......GNIS, 1978 - 2020Hydrography.....NationalHydrography Dataset,2004 - 2020Contours.....NationalElevationDataset,2021Boundaries.....Multiplesources;seemetadatafile2019 - 2021PublicLandSurveySystem......BLM,2021Wetlands......FWSNationalWetlandsInventory1975 - 1975





State Route