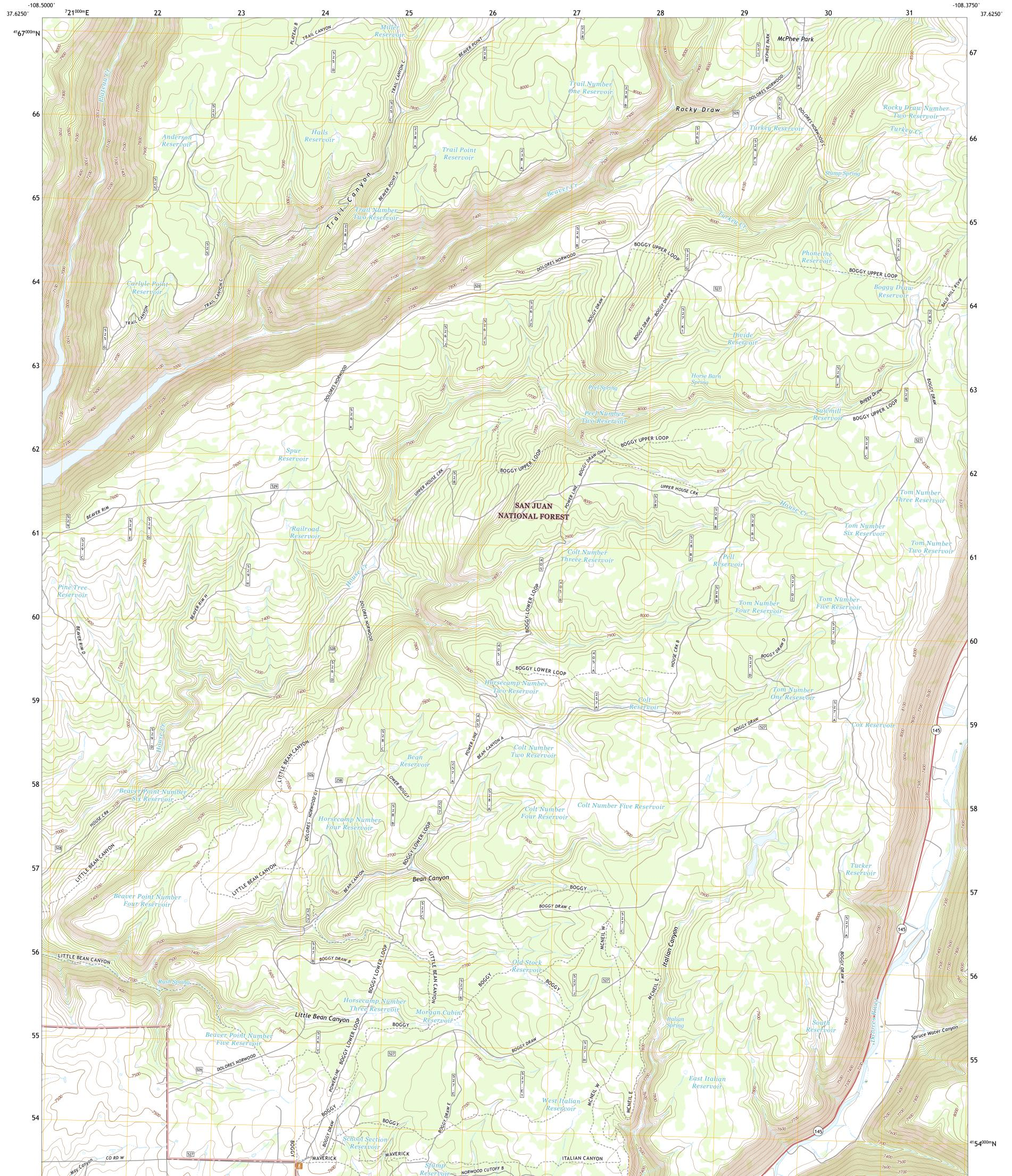


U.S. DEPARTMENT OF THE INTERIOR U.S. GEOLOGICAL SURVEY



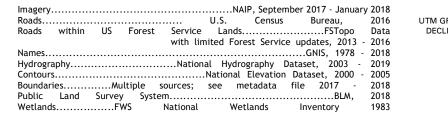
UTSIST STRUCT

BOGGY DRAW QUADRANGLE COLORADO - MONTEZUMA COUNTY 7.5-MINUTE SERIES

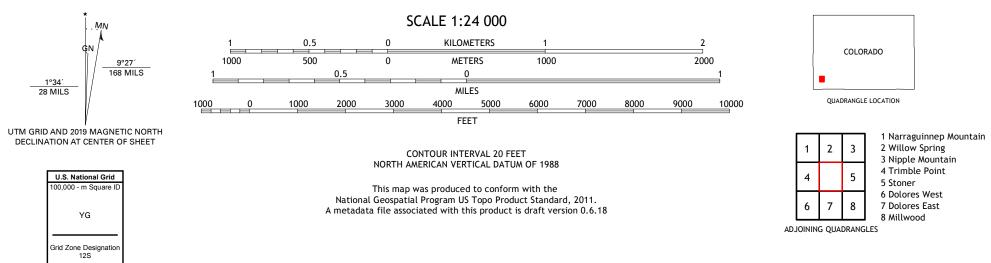




Produced by the United States Geological Survey North American Datum of 1983 (NAD83) World Geodetic System of 1984 (WGS84). Projection and 1 000-meter grid:Universal Transverse Mercator, Zone 12S This map is not a legal document. Boundaries may be generalized for this map scale. Private lands within government reservations may not be shown. Obtain permission before entering private lands.



_____1°34′ _____28 MILS



ROAD CLASSIFICATION Expressway Local Connector Secondary Hwy Local Road Ramp 4WD US Route State Route lnterstate Route FS Passenger FS High Clearance Route FS Primary Route Route Check with local Forest Service unit for current travel conditions and restrictions. BOGGY DRAW, CO 2019