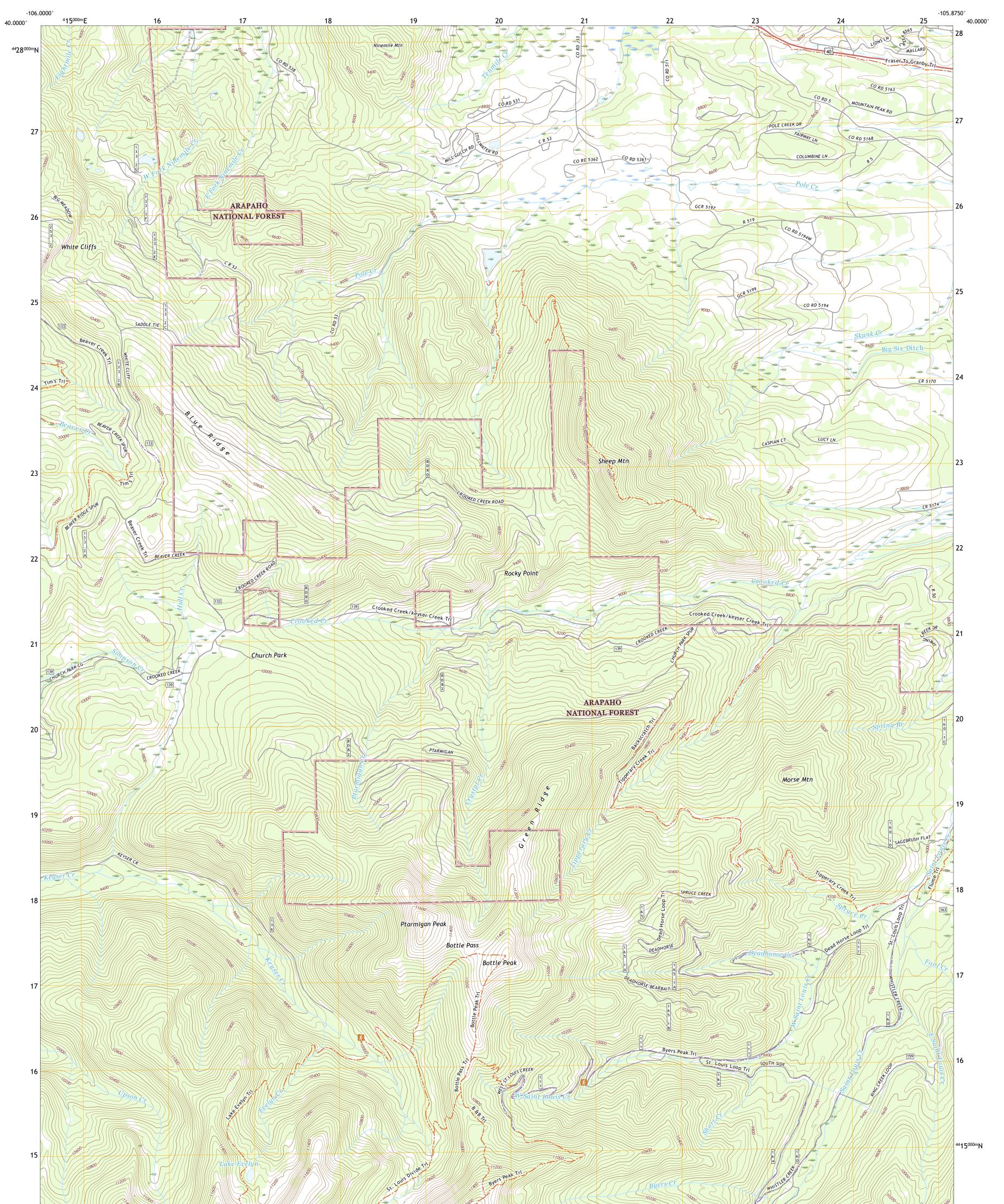


BOTTLE PASS QUADRANGLE COLORADO - GRAND COUNTY

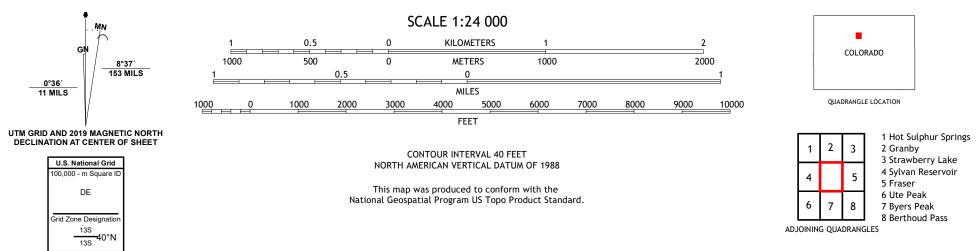
7.5-MINUTE SERIES

UTS STATE

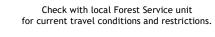




Produced by the United States Geological Survey North American Datum of 1983 (NAD83) World Geodetic System of 1984 (WGS84). Projection and 1 000-meter grid:Universal Transverse Mercator, Zone 13S This map is not a legal document. Boundaries may be generalized for this map scale. Private lands within government reservations may not be shown. Obtain permission before entering private lands.







BOTTLE PASS, CO



NSN. 7 6 4 3 0 1 6 3 5 8 4 7 4 NGA REF NO.U S G S X 2 4 K 4 9 5 4