

The National Map US Topo

PORTST STRUCE

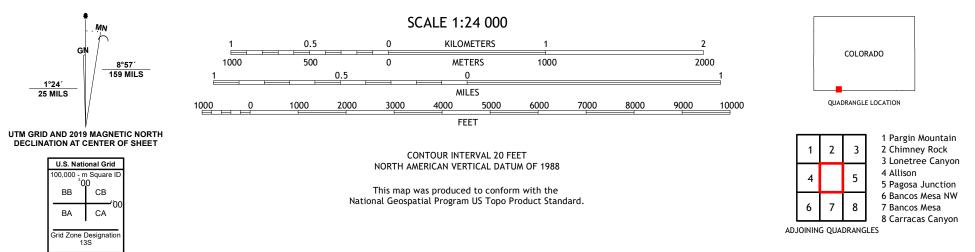
CARRACAS QUADRANGLE COLORADO - NEW MEXICO 7.5-MINUTE SERIES





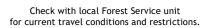
Produced by the United States Geological Survey North American Datum of 1983 (NAD83) World Geodetic System of 1984 (WGS84). Projection and 1 000-meter grid:Universal Transverse Mercator, Zone 13S This map is not a legal document. Boundaries may be generalized for this map scale. Private lands within government reservations may not be shown. Obtain permission before entering private lands.

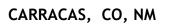
Imagery......NAIP, October 2017 - May 2020 Roads......NAIP, October 2017 - May 2020 Roads within US Forest Service Lands........FSTopo Data with limited Forest Service updates, Not Available Names.......GNIS, 1978 - 2021 Hydrography.....National Hydrography Dataset, 2000 - 2021 Contours.....National Elevation Dataset, 2004 Boundaries......Multiple sources; see metadata file 2017 - 2021 Public Land Survey System......BLM, 2019 - 2021 Wetlands......FWS National Wetlands Inventory 1984 - 1987



ROAD CLASSIFICATION







2022