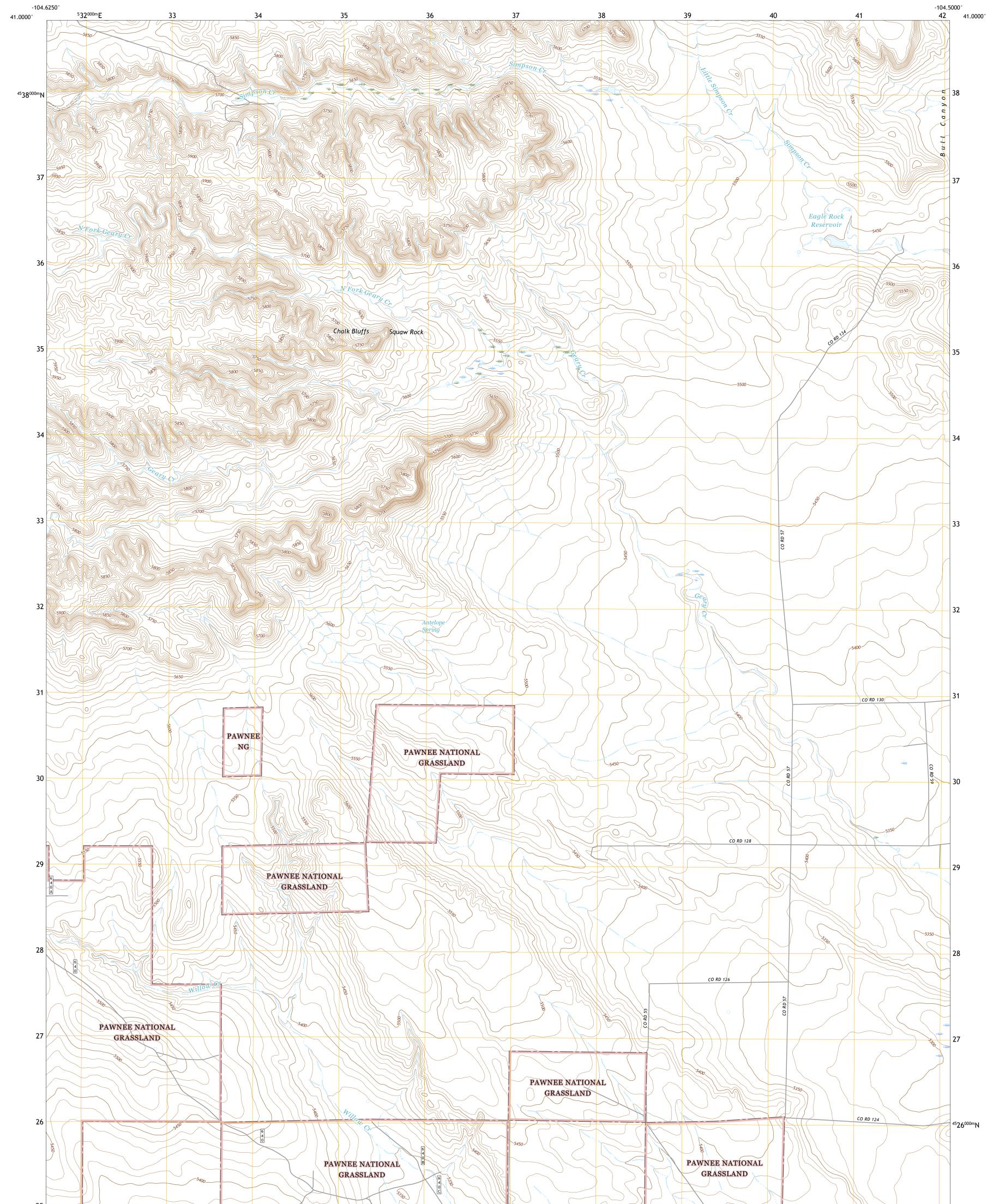


U.S. DEPARTMENT OF THE INTERIOR U.S. GEOLOGICAL SURVEY



USSEST SEPARCE USSEST

CHALK BLUFFS EAST QUADRANGLE COLORADO - WELD COUNTY 7.5-MINUTE SERIES





Produced by the United States Geological Survey North American Datum of 1983 (NAD83) World Geodetic System of 1984 (WGS84). Projection and 1 000-meter grid:Universal Transverse Mercator, Zone 13T This map is not a legal document. Boundaries may be generalized for this map scale. Private lands within government reservations may not be shown. Obtain permission before entering private lands.

....NAIP, August 2017 - November 2017

 Imagery......NAIP, August 2017 - November 2017

 Roads......U.S. Census Bureau, Not Available

 Roads within US Forest Service Lands.......FSTopo Data

 with limited Forest Service updates, 2016

 Names......GNIS, 1978 - 2018

 Hydrography.....National Hydrography Dataset, 2004 - 2019

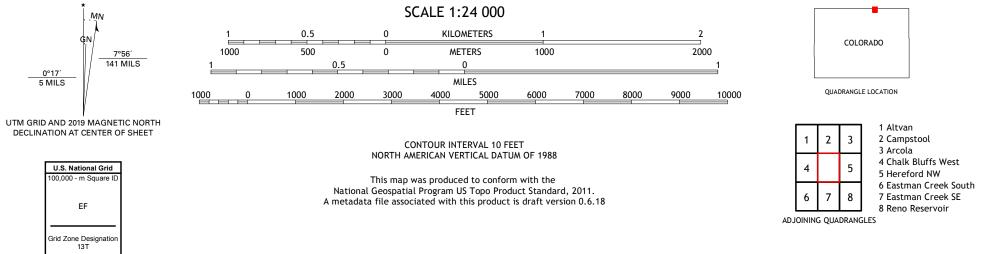
 Contours.....Multiple sources; see metadata file 2017 - 2018

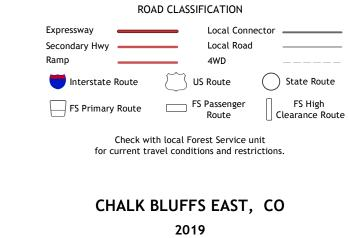
 Public Land Survey System......BLM, 2018

 Wetlands.....FWS National Wetlands Inventory 1975

Imagery... Roads.....

_____0°17′____ 5 MILS





NSN. 7 6 4 3 0 1 6 3 5 8 5 8 6 NGA REF NO. US GSX 2 4 K 8 0 6 7