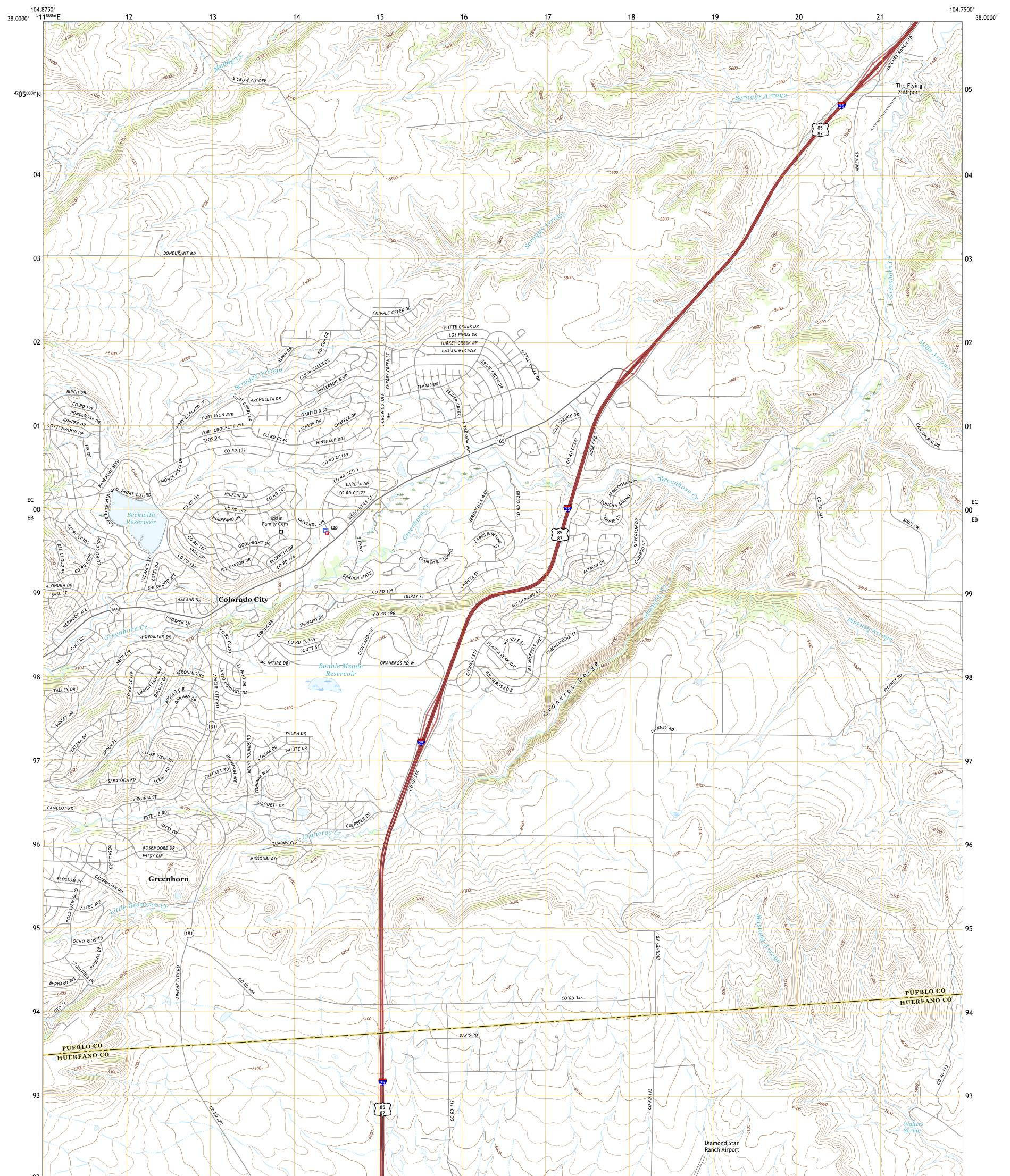
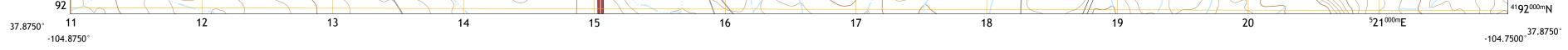


U.S. DEPARTMENT OF THE INTERIOR U.S. GEOLOGICAL SURVEY



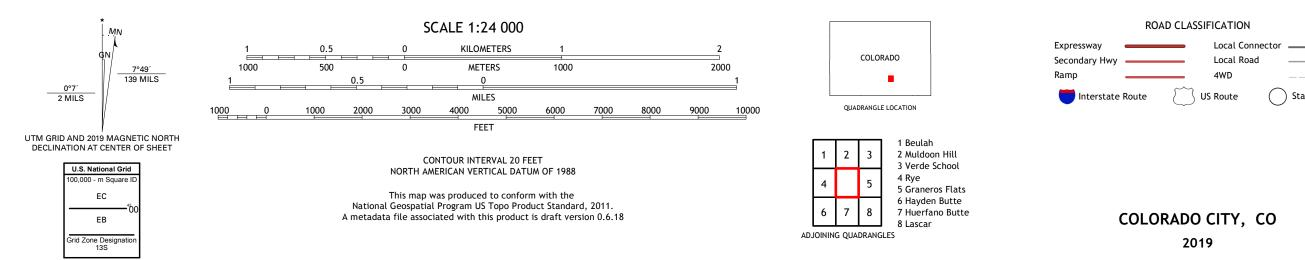
COLORADO CITY QUADRANGLE COLORADO 7.5-MINUTE SERIES





Produced by the United States Geological Survey North American Datum of 1983 (NAD83) World Geodetic System of 1984 (WGS84). Projection and 1 000-meter grid:Universal Transverse Mercator, Zone 13S This map is not a legal document. Boundaries may be generalized for this map scale. Private lands within government reservations may not be shown. Obtain permission before entering private lands.

Imagery.... Roads..... Names.... Hydrography..... Contours...... Boundaries..... Public Land Survey System..... Wetlands......FWS Natio National Wetlands Wetlands..... Inventory 1975



NSN. 7643016358638 NGA REF NO. US GS X 24 K 9651

State Route