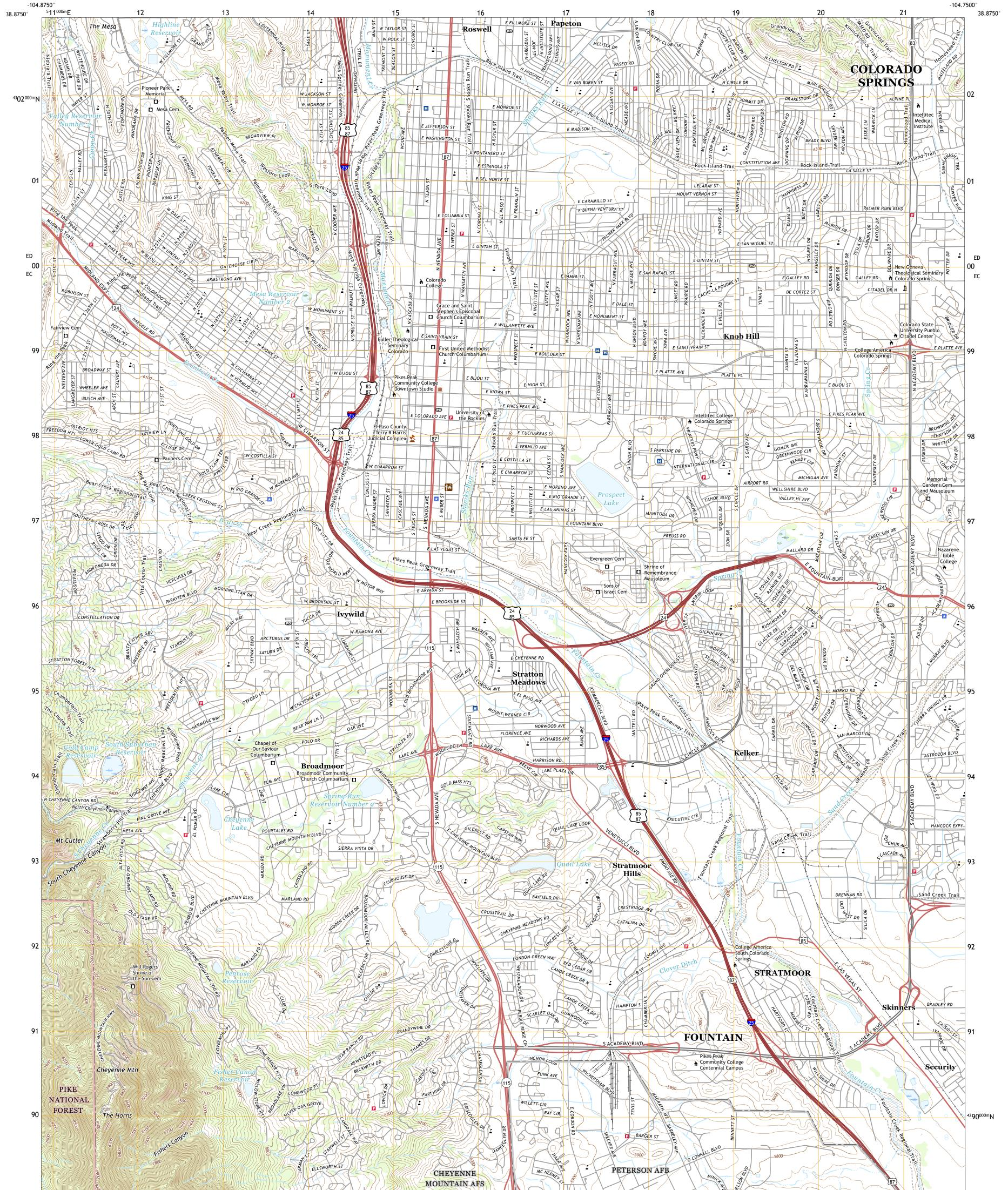


## U.S. DEPARTMENT OF THE INTERIOR U.S. GEOLOGICAL SURVEY



ULS STRATE

COLORADO SPRINGS QUADRANGLE COLORADO - EL PASO COUNTY 7.5-MINUTE SERIES

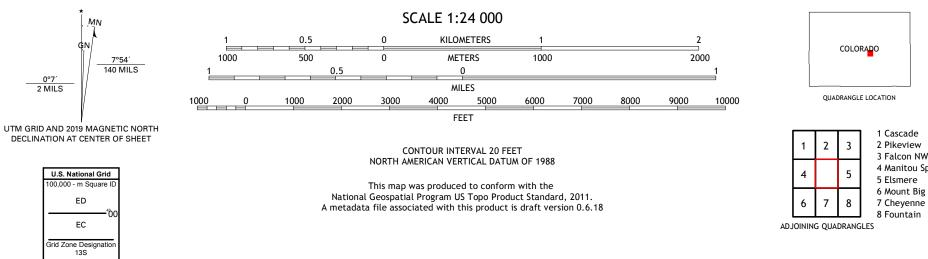


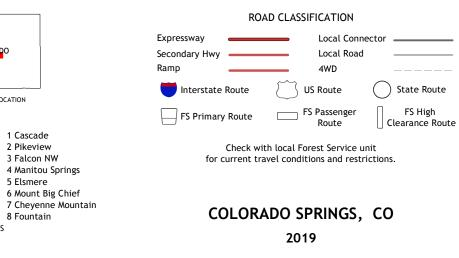


Produced by the United States Geological Survey North American Datum of 1983 (NAD83) World Geodetic System of 1984 (WGS84). Projection and 1 000-meter grid: Universal Transverse Mercator, Zone 13S This map is not a legal document. Boundaries may be generalized for this map scale. Private lands within government reservations may not be shown. Obtain permission before entering private lands.

.....NAIP, November 2017 - January 2018 Imagery.. U.S. Census Bureau, 2016 - Lands......FSTopo Data Roads.... Roads within US Forest Service Lands... with limited Forest Service updates, 2013 ......GNIS, 1978 - 2019 Names.. Hydrography..... ..National Hydrography Dataset, 2004 2003 2018 .....National Elevation Dataset, .....Nultiple sources; see metadata file 2017 Contours.. Boundaries..... Public Land Survey System..... ...BLM, 2018 Wetlands.....FWS National Wetlands Inventory 1999

\_\_\_\_\_0°7′ 2 MILS





## NSN. 7 6 4 3 0 1 6 3 5 8 6 4 0 NGA REF NO. US GS X 2 4 K 9 6 5 5